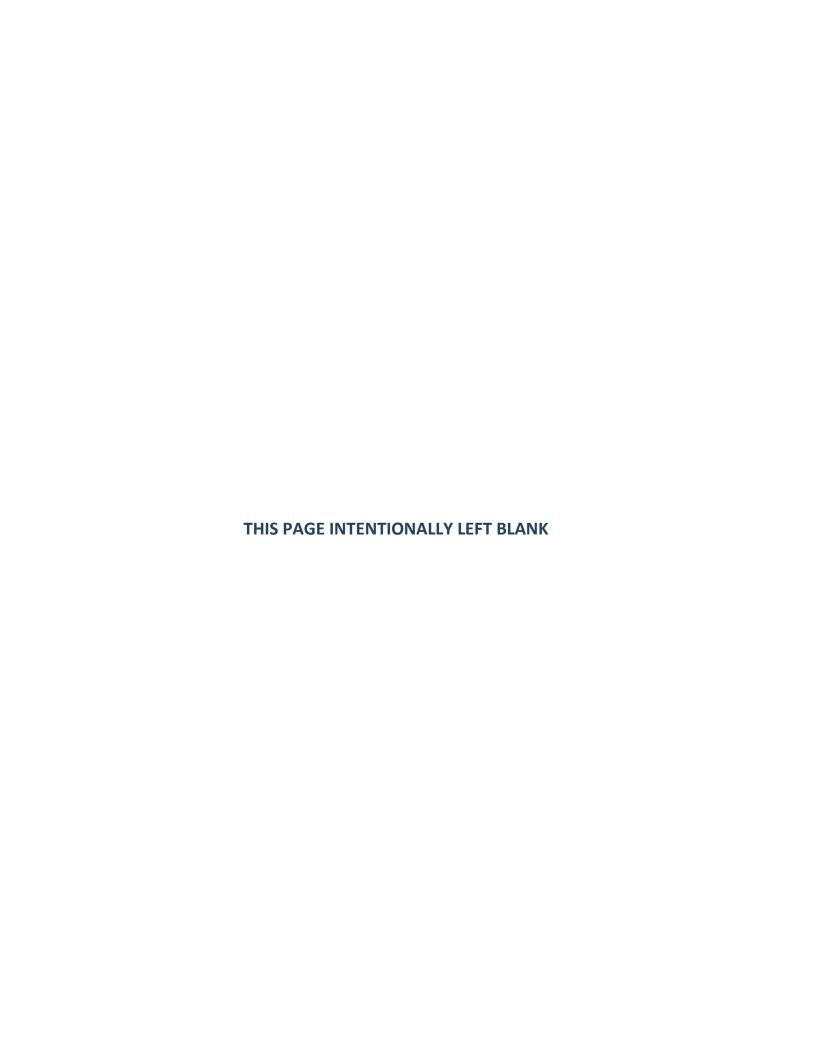
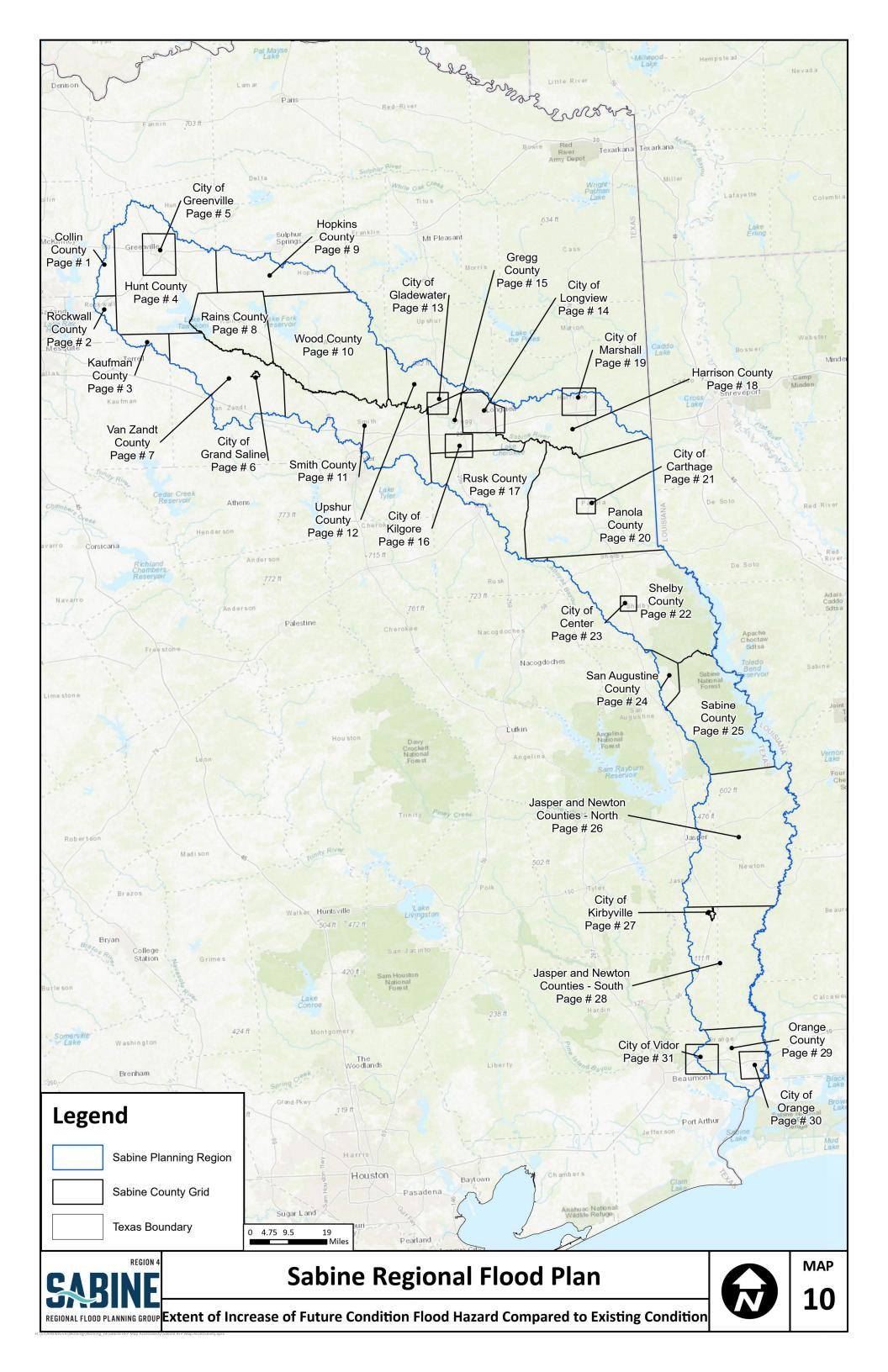
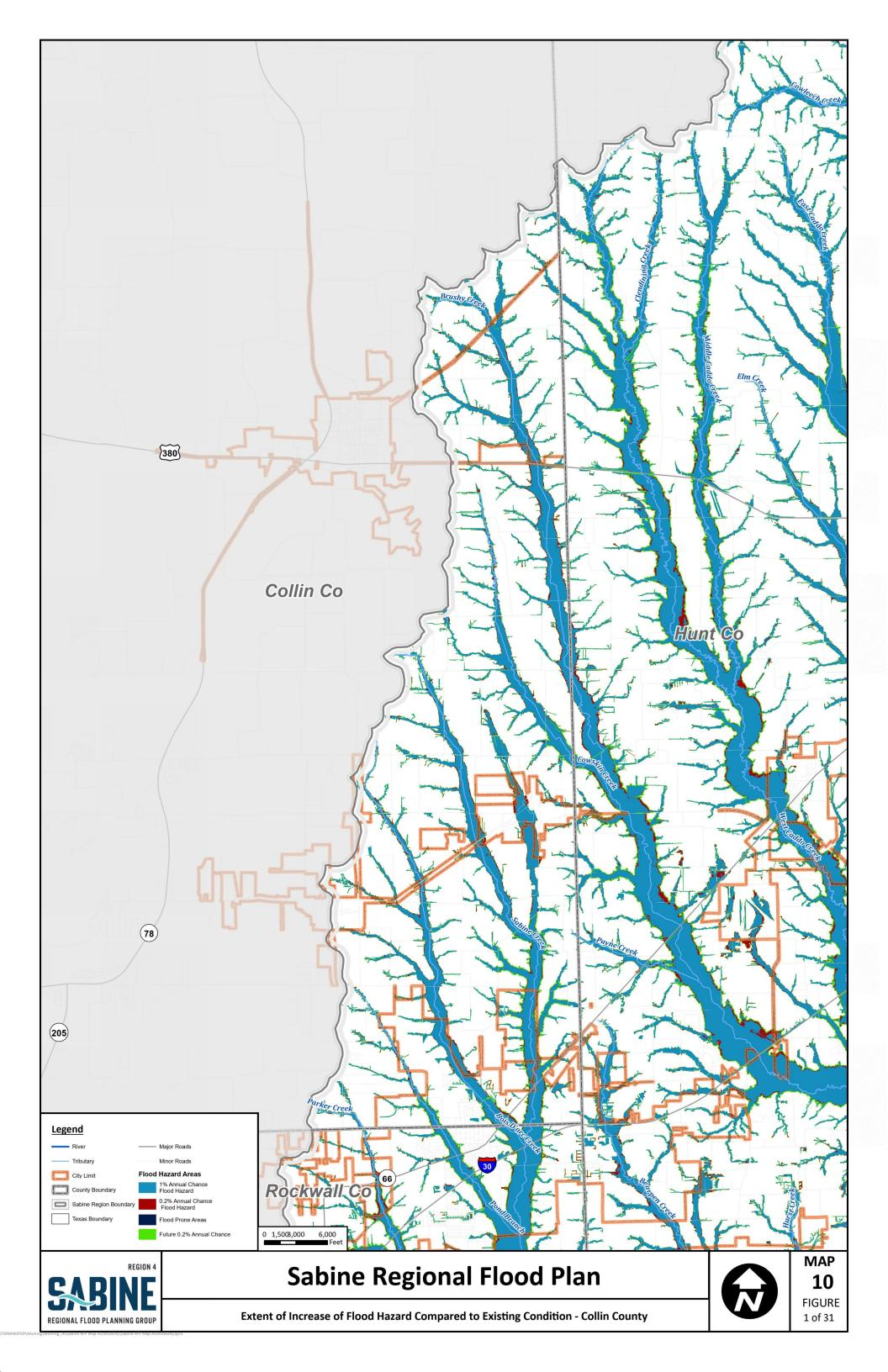
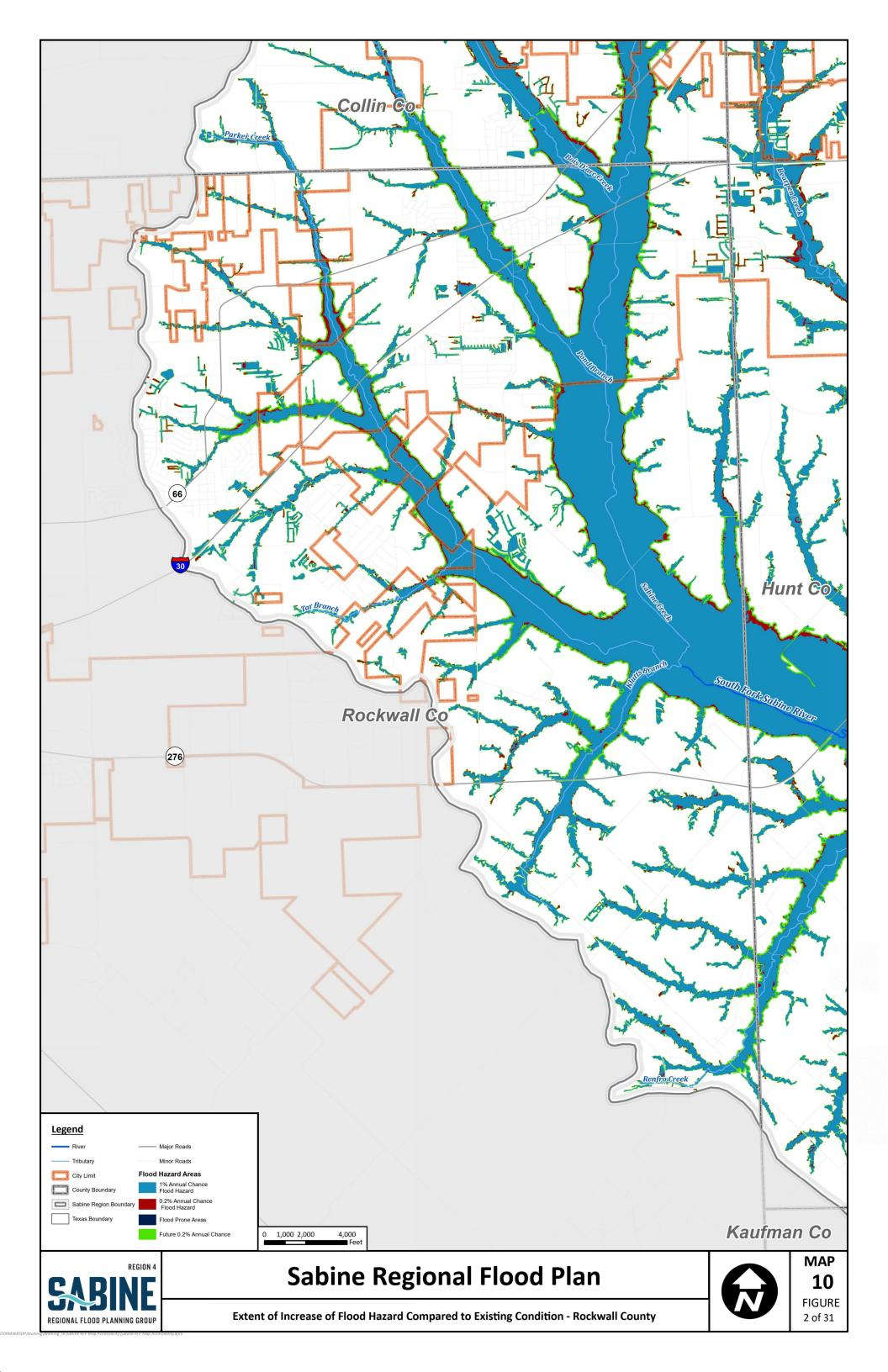
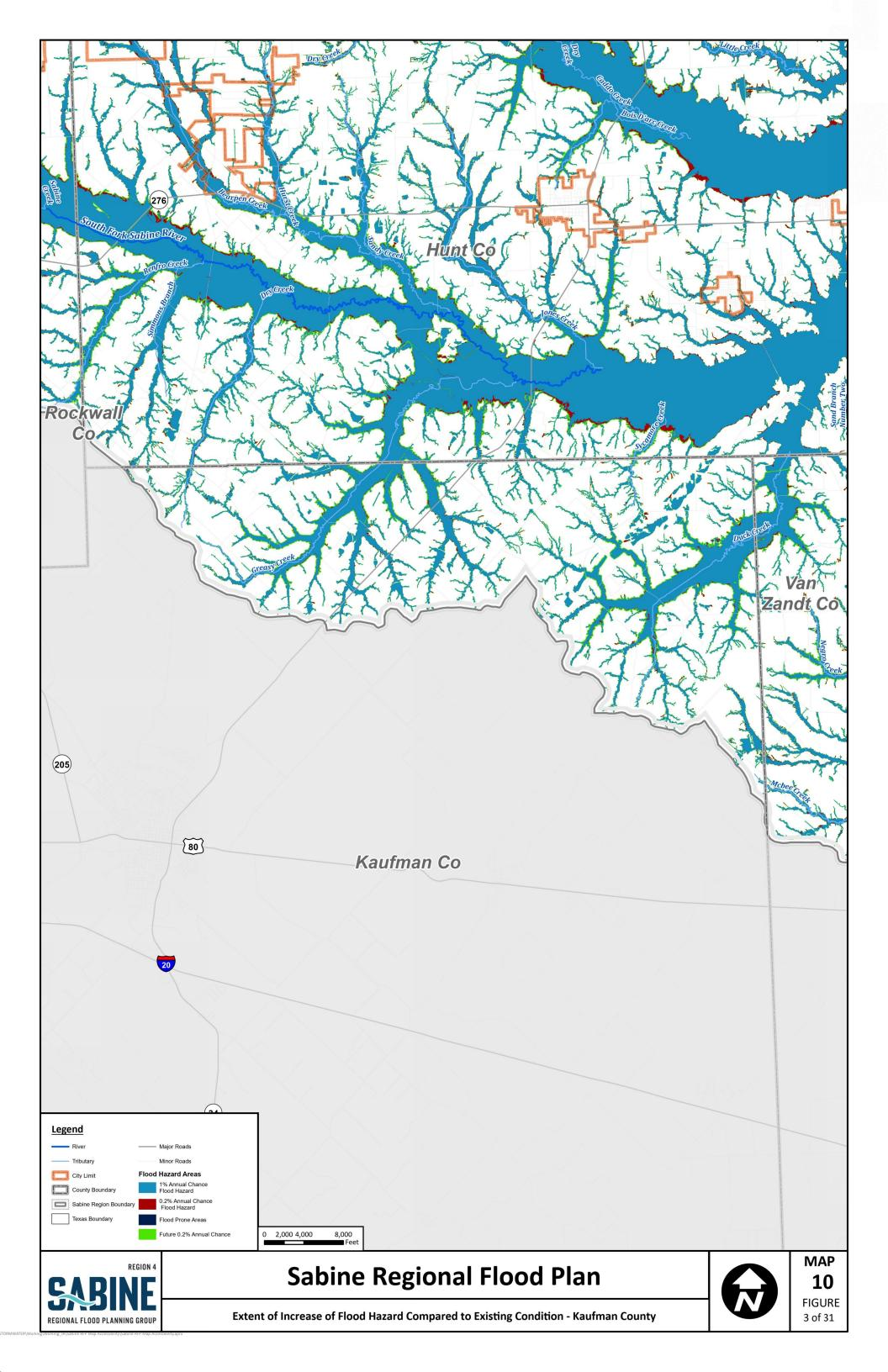
APPENDIX 2-A SUPPORTING MAPS FOR CHAPTER 2

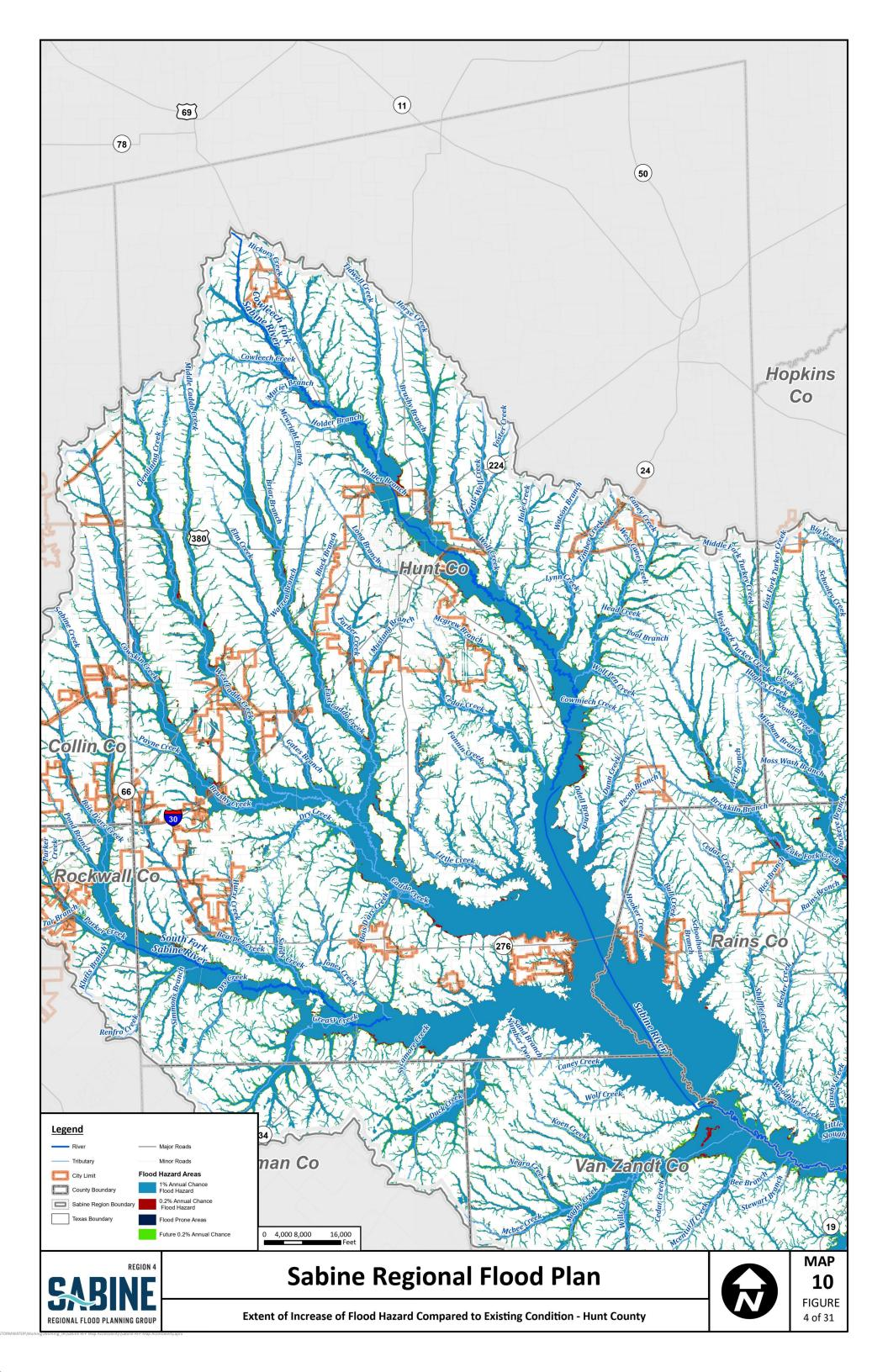


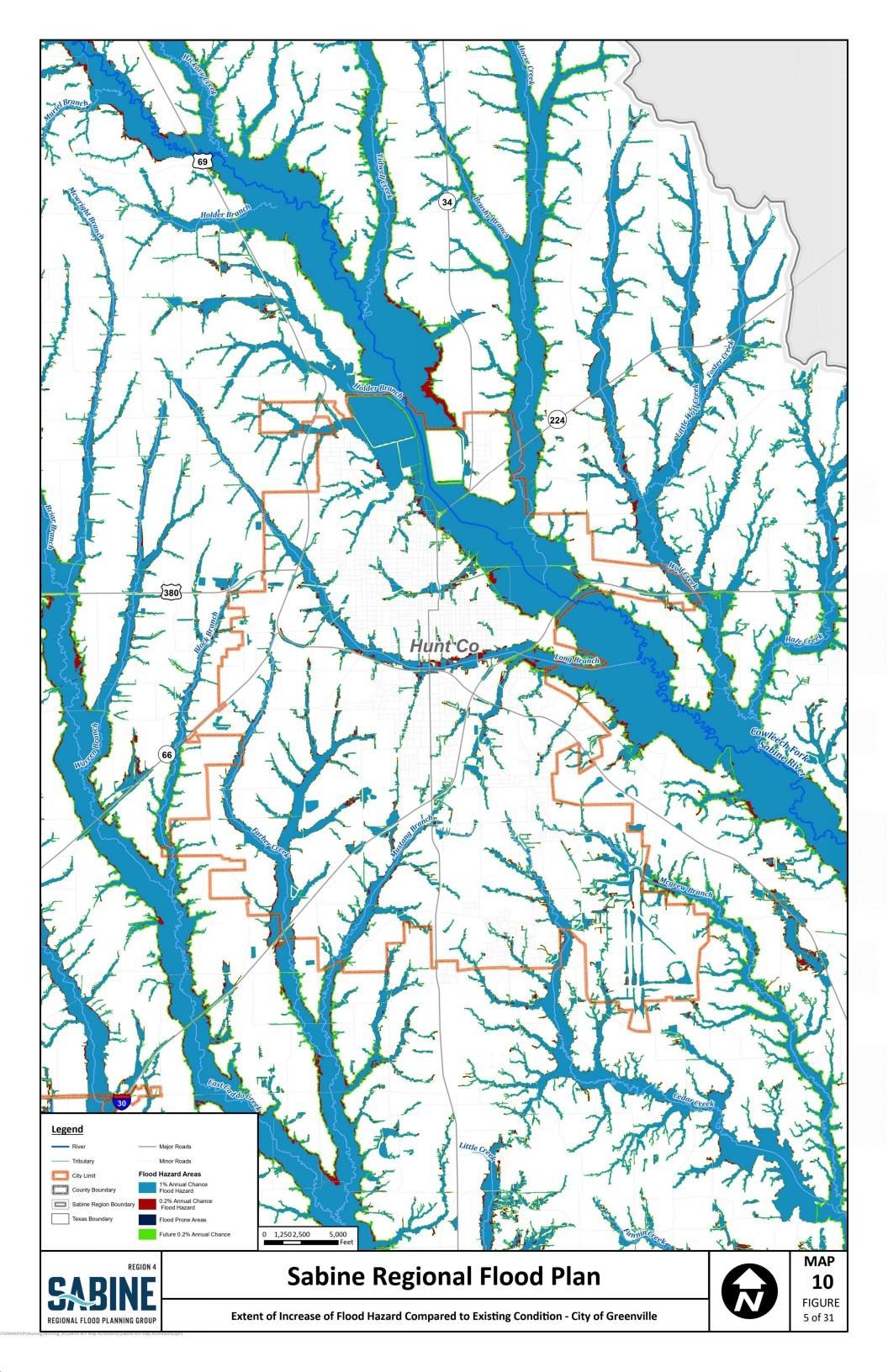


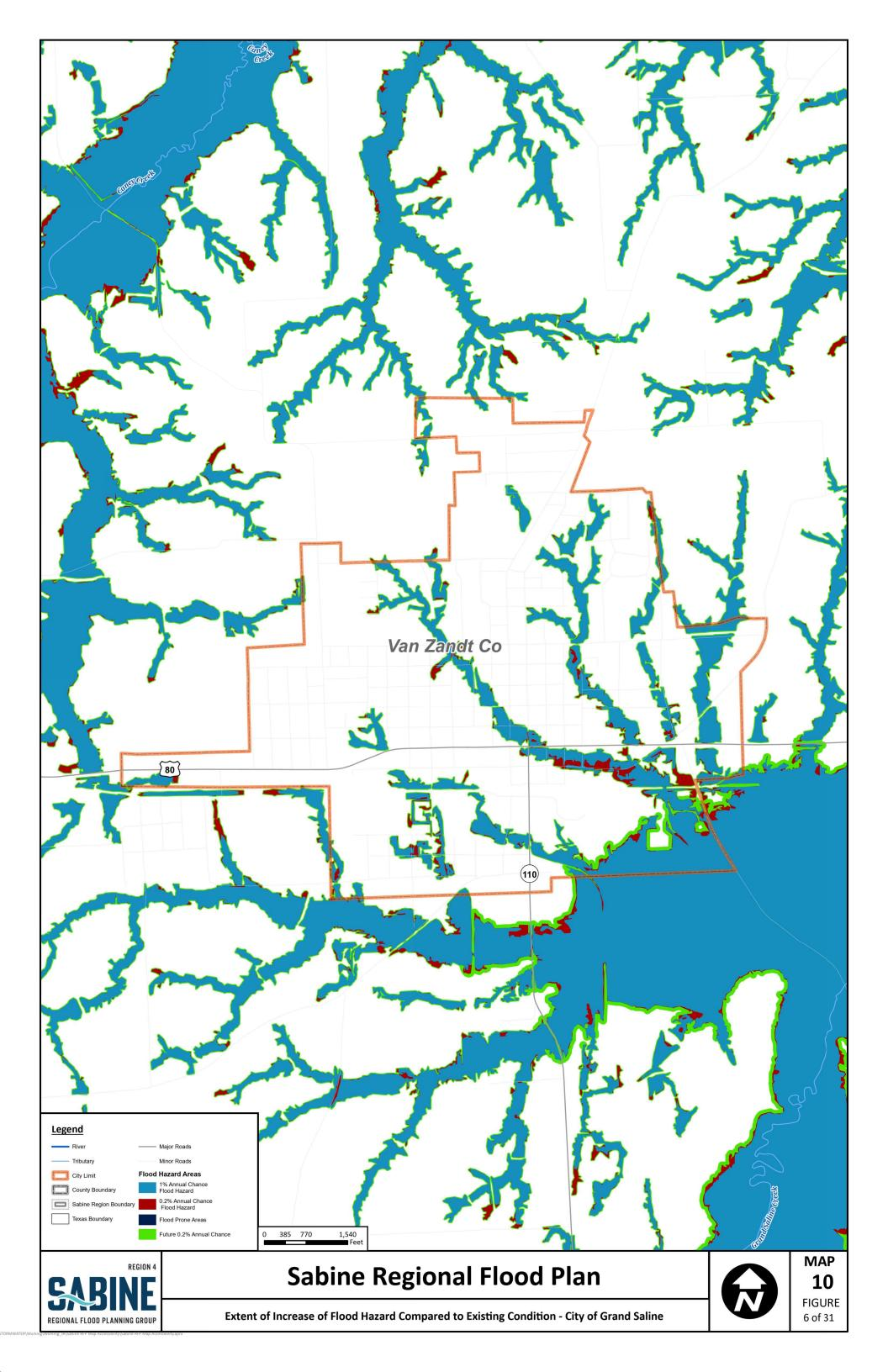


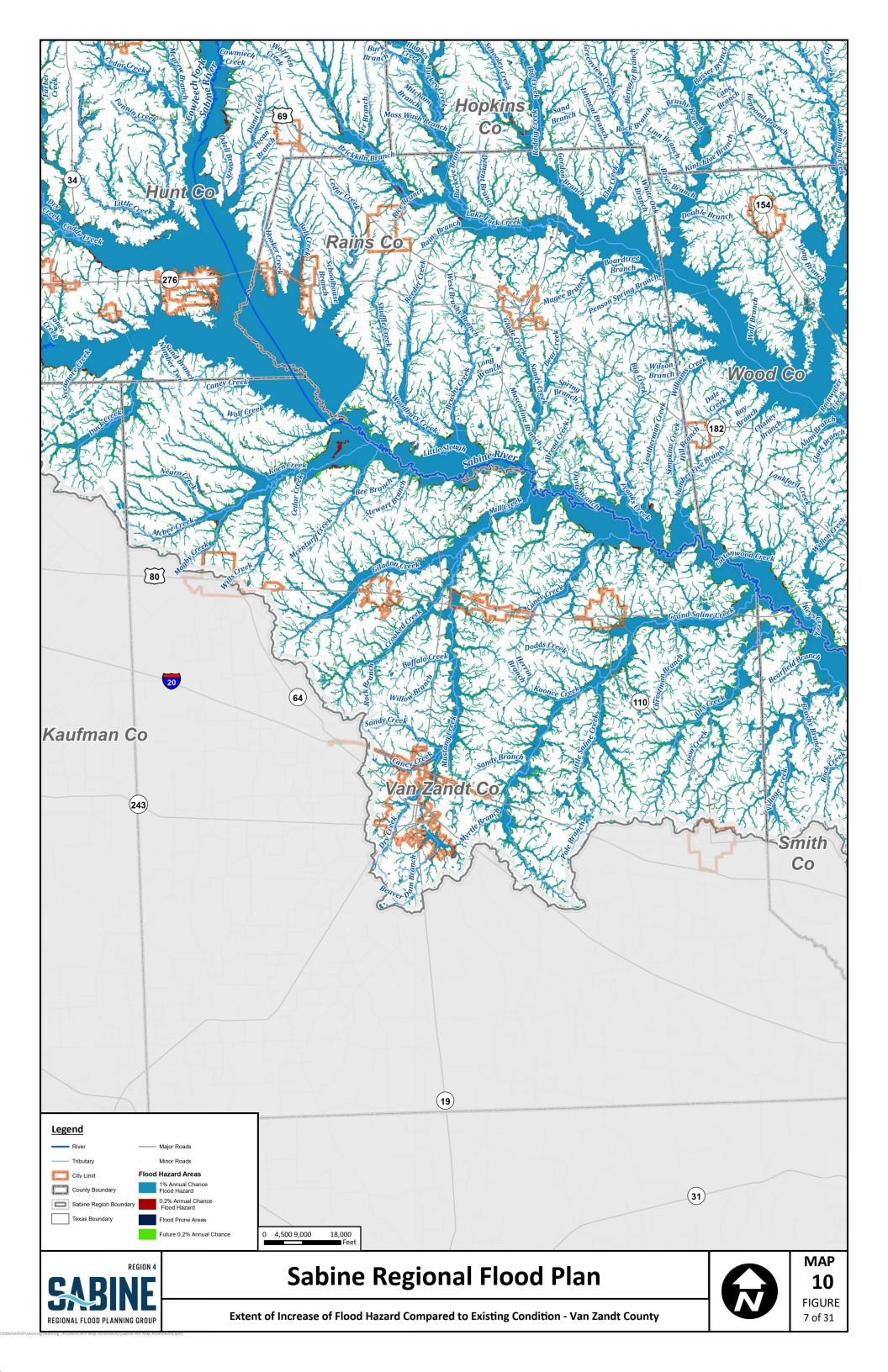


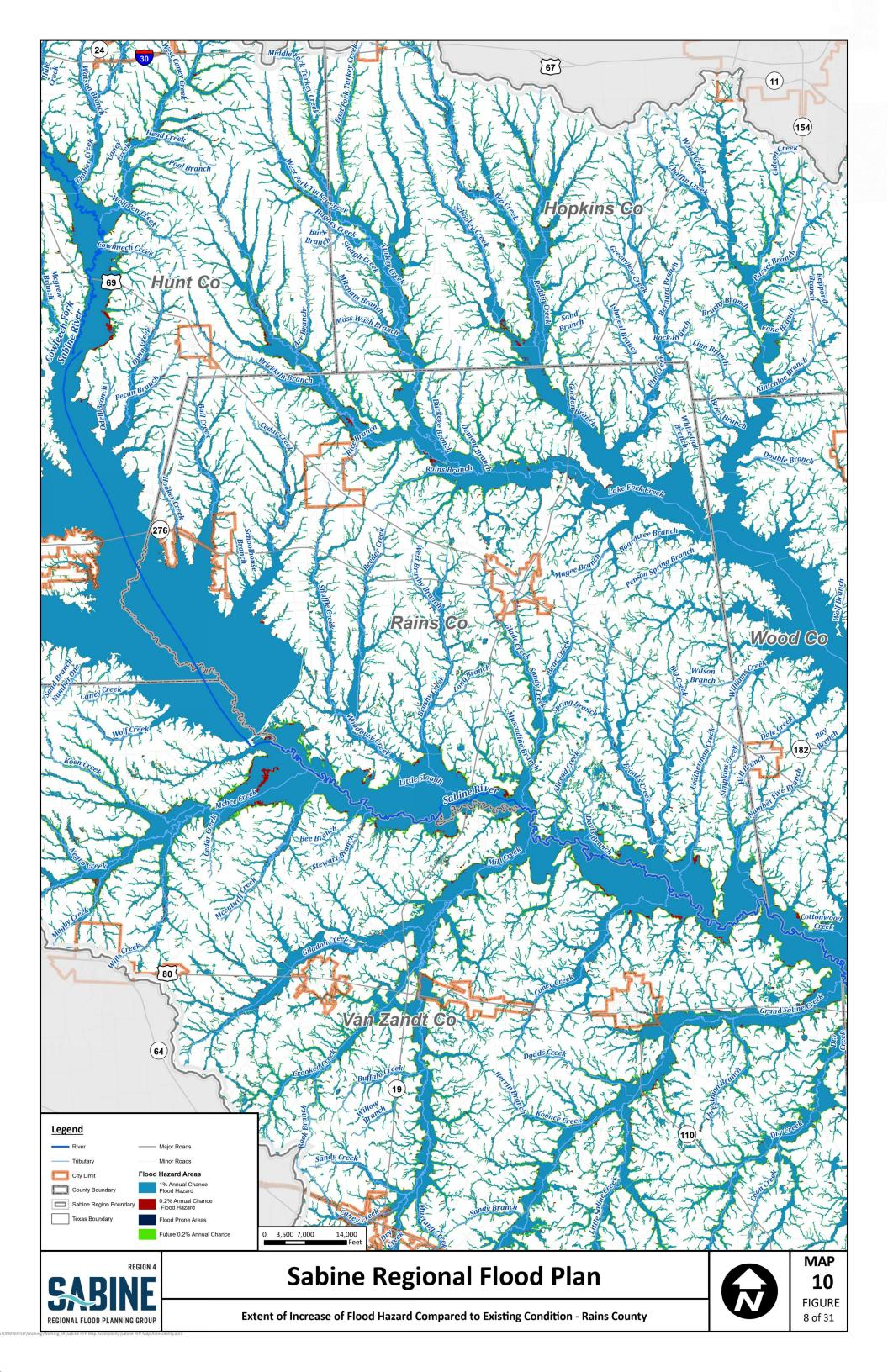


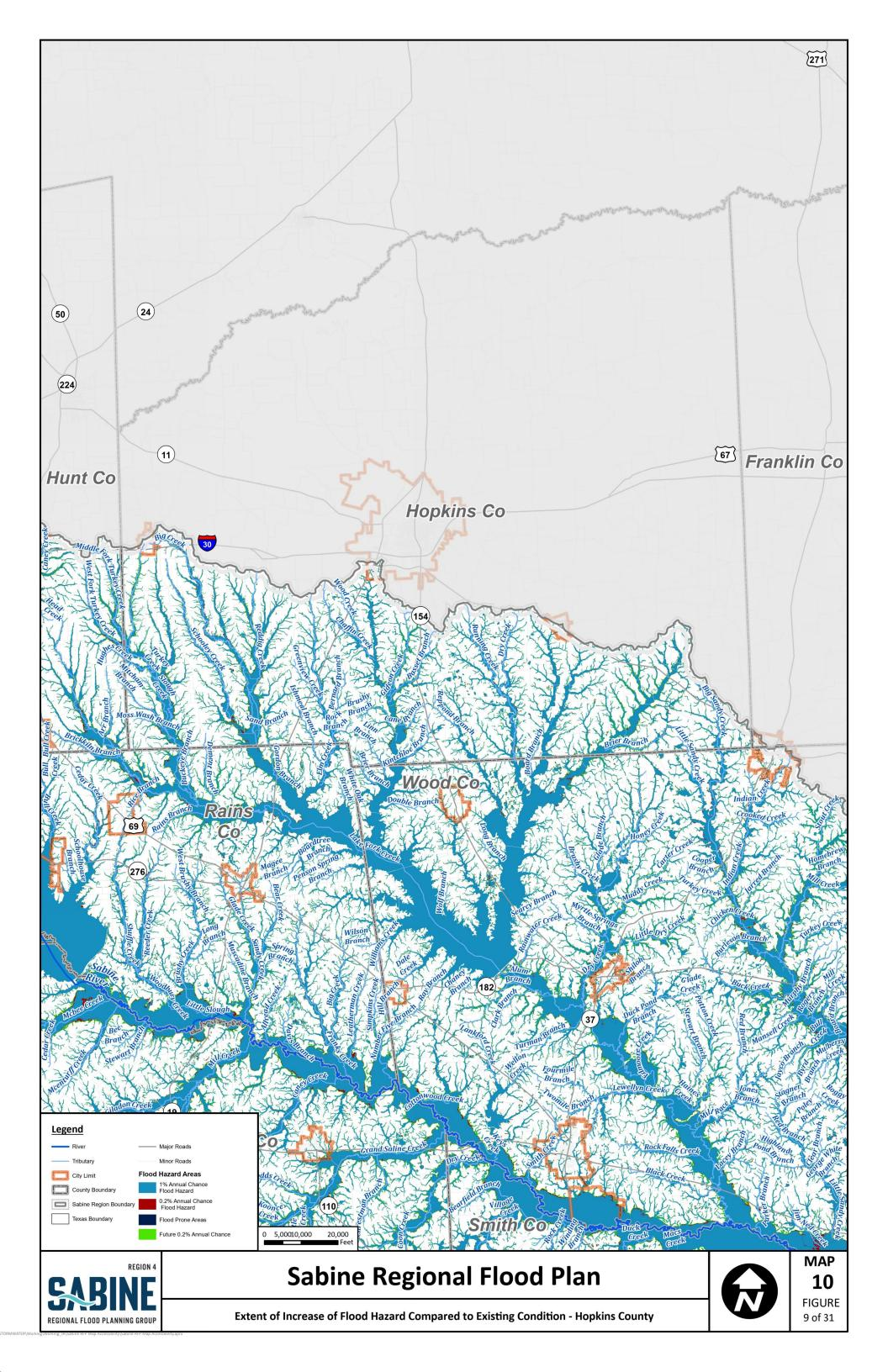


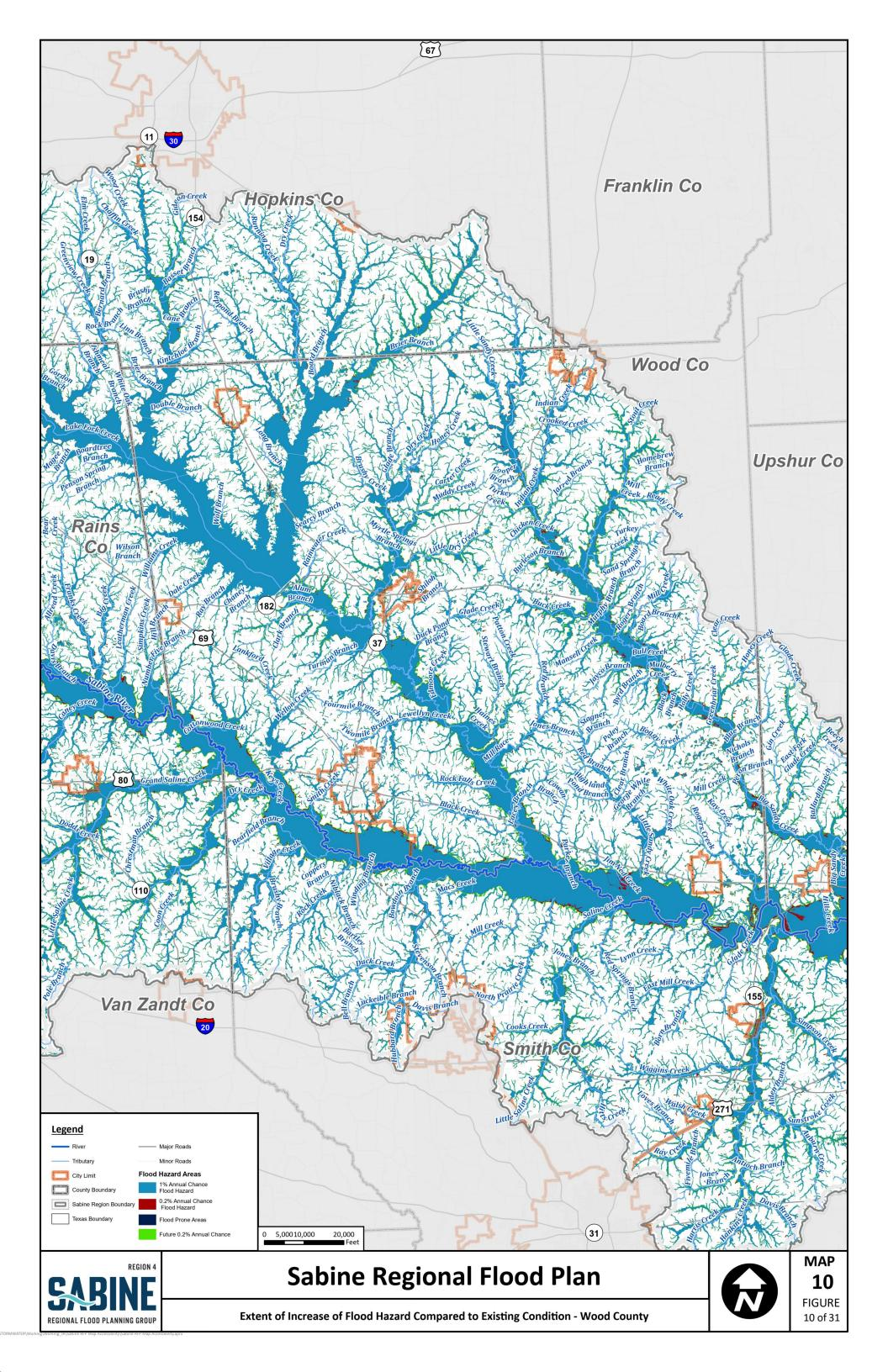


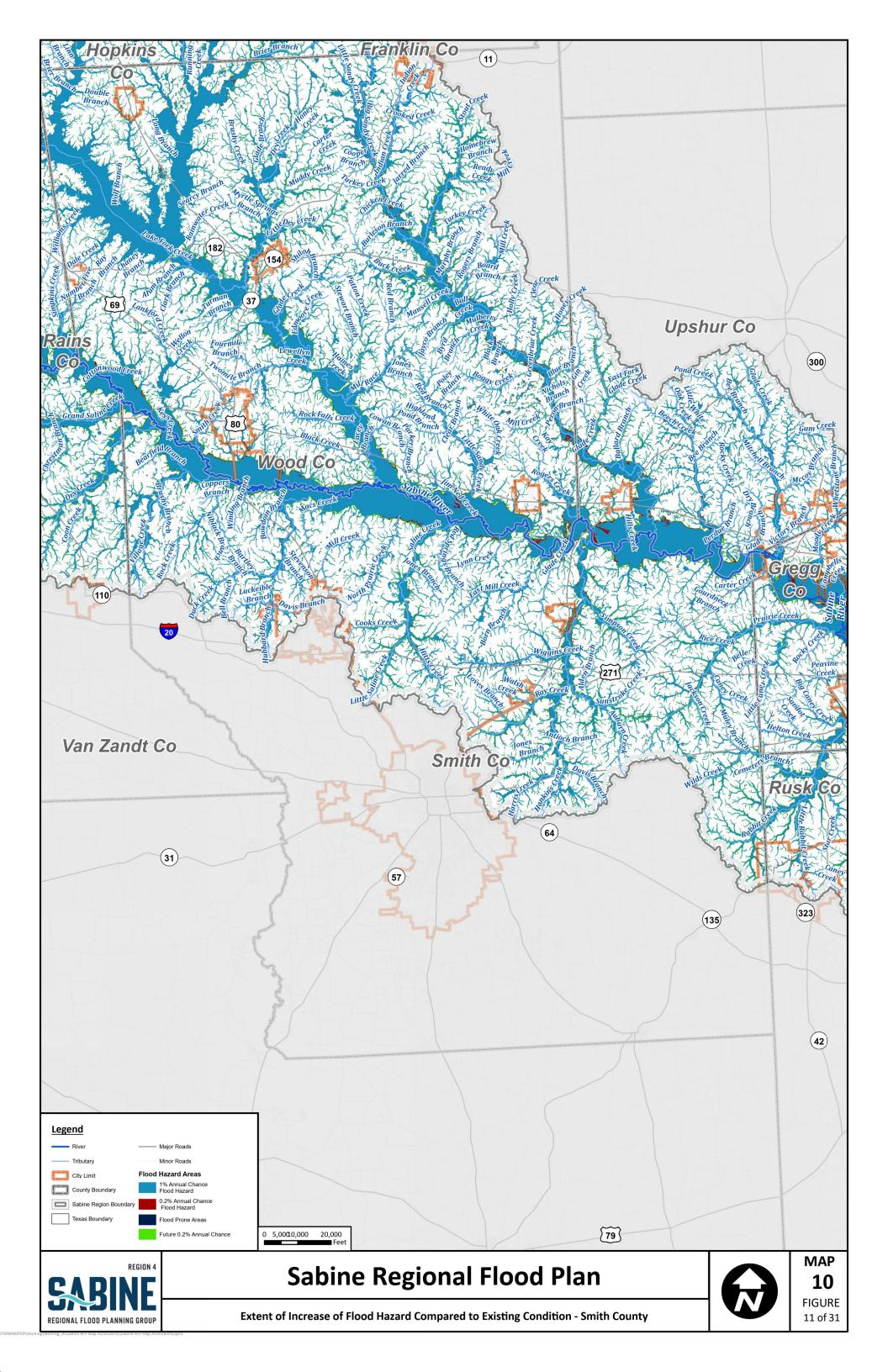


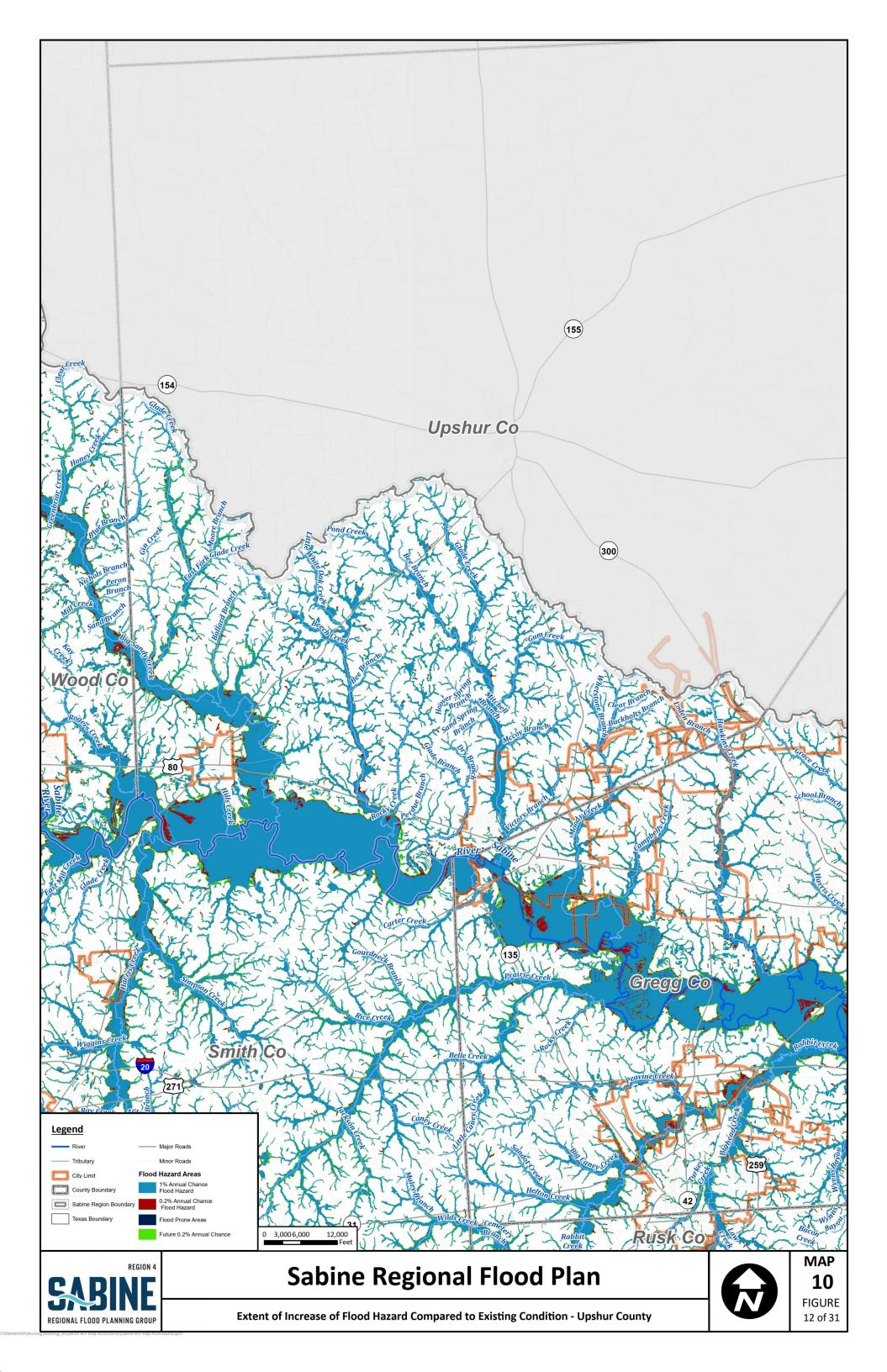


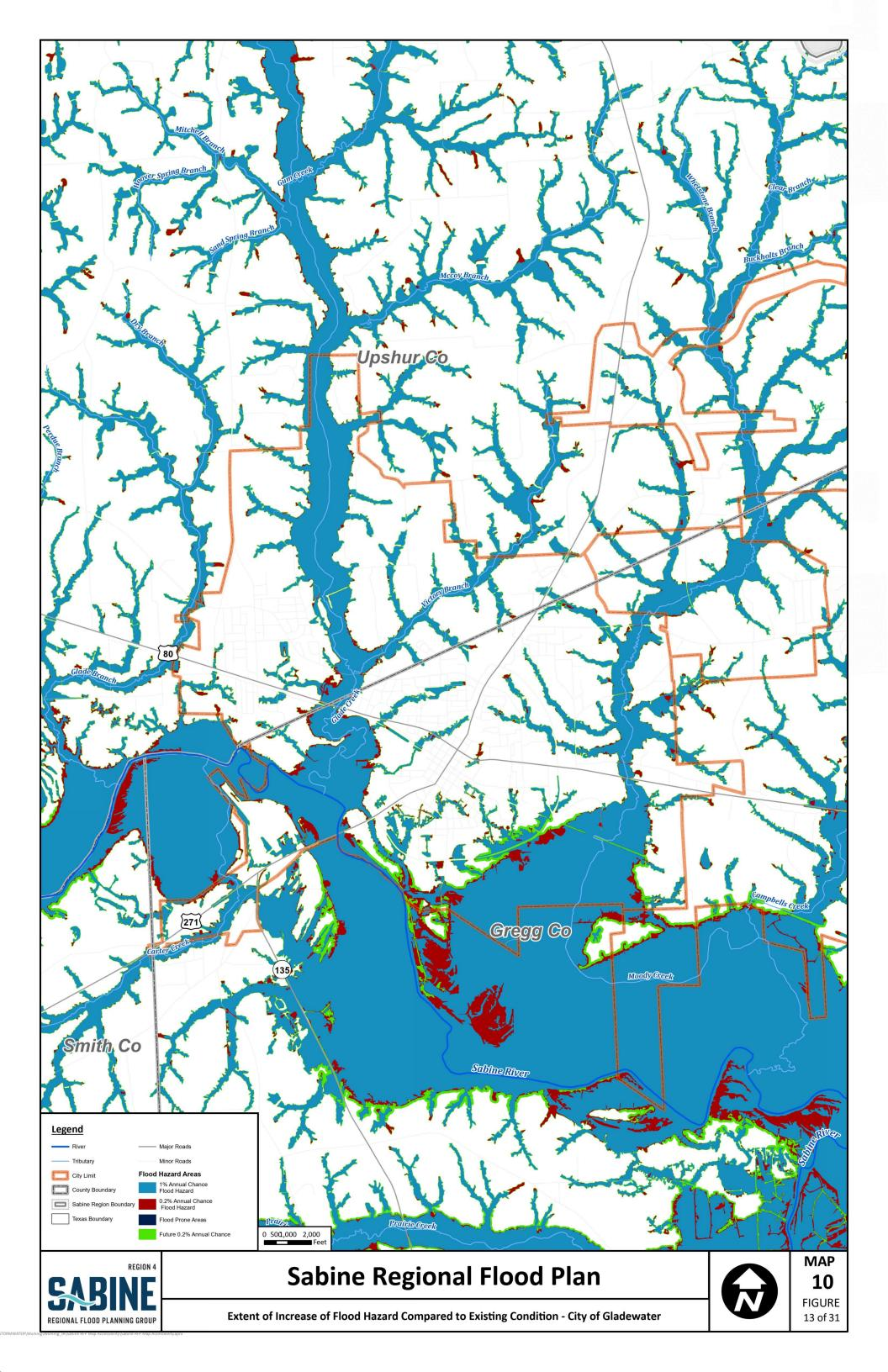


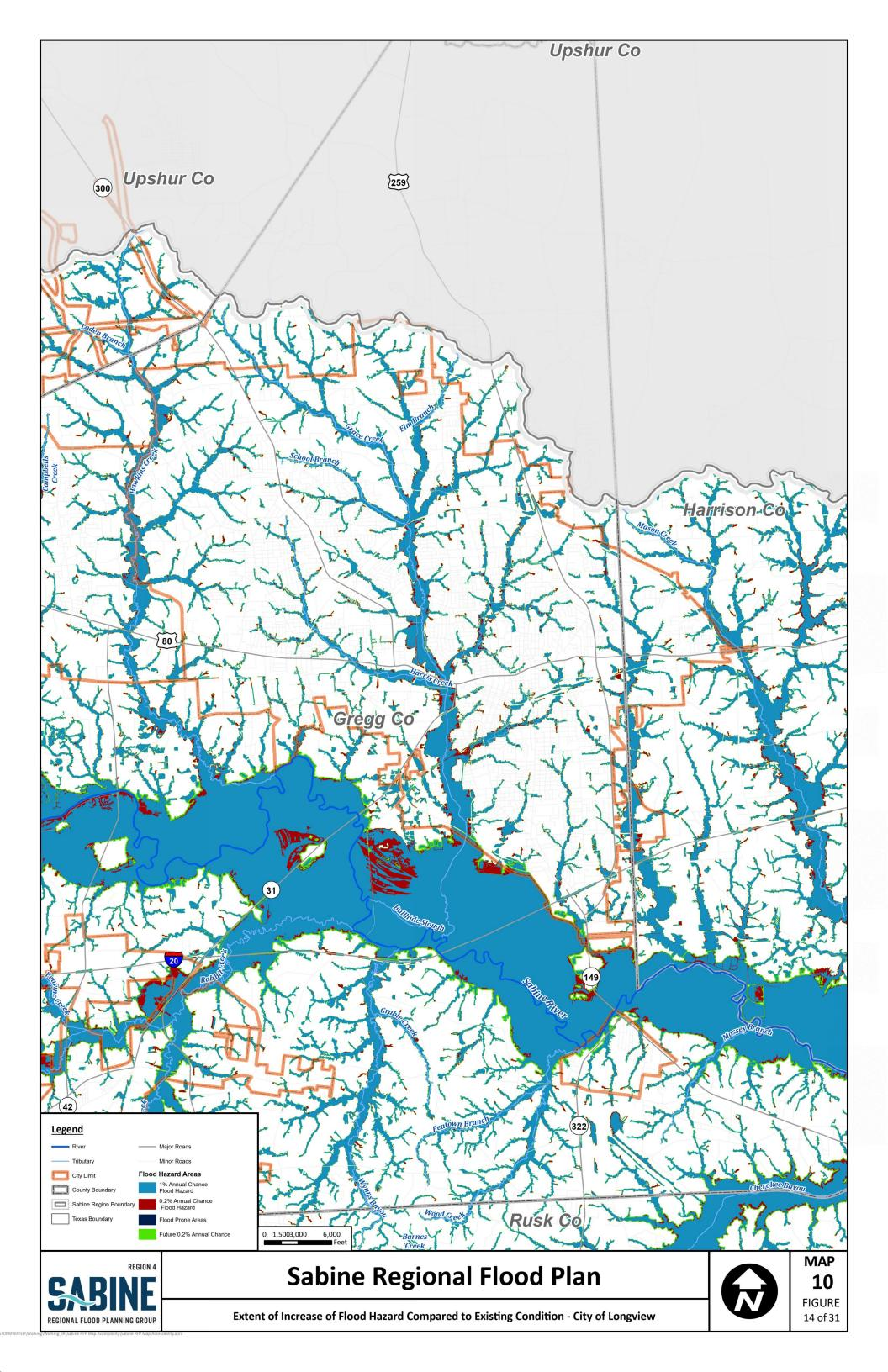


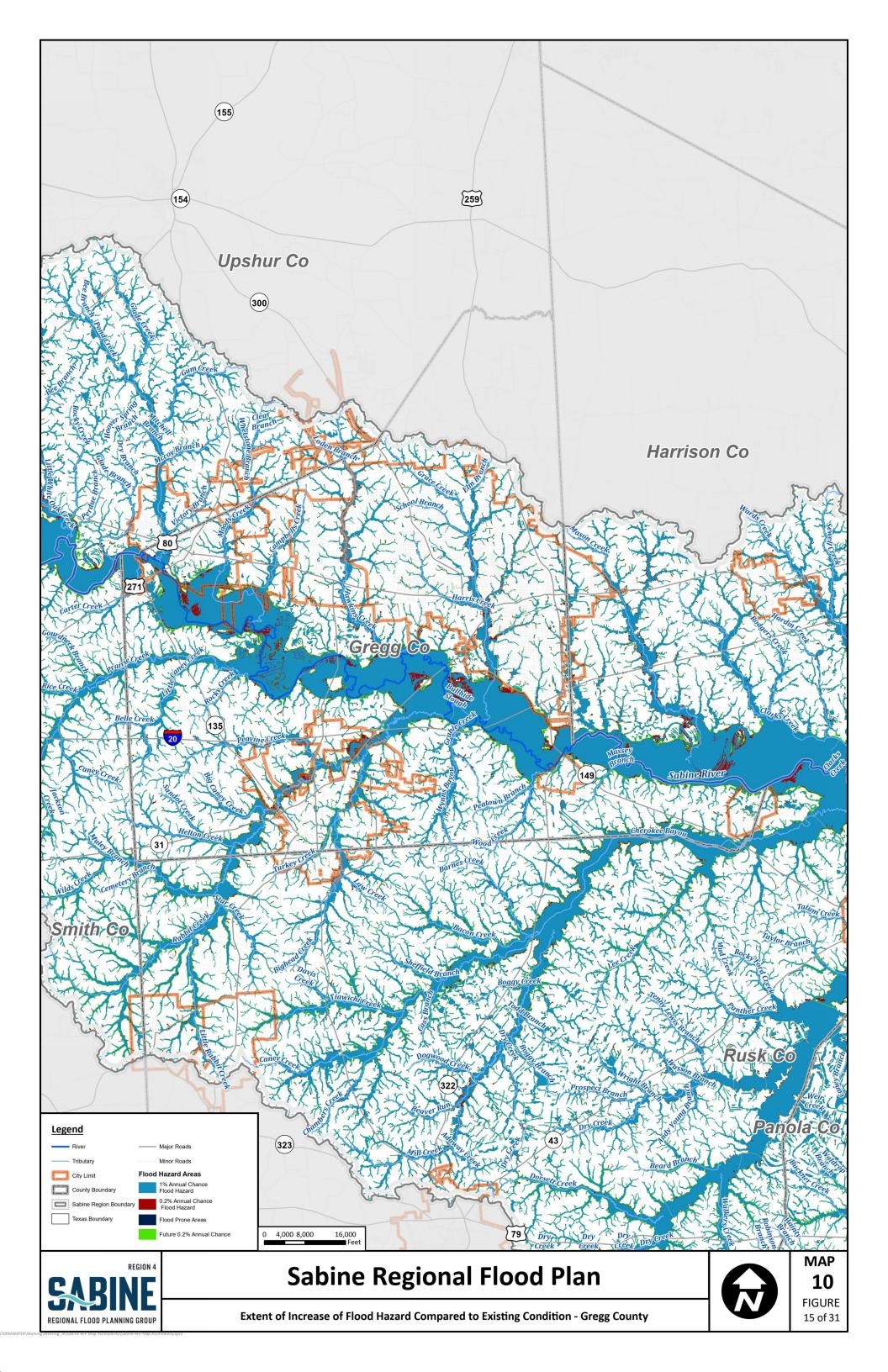


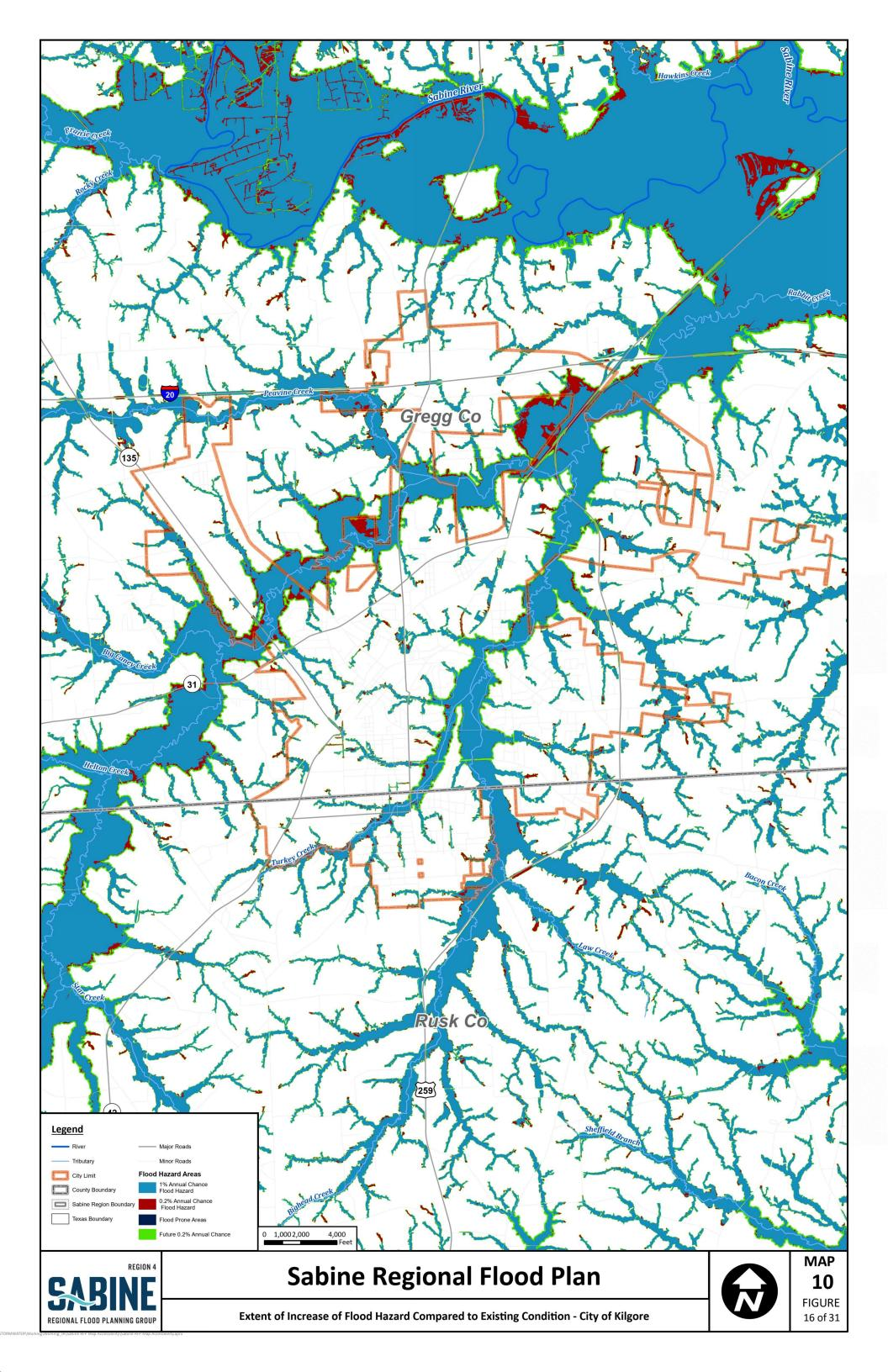


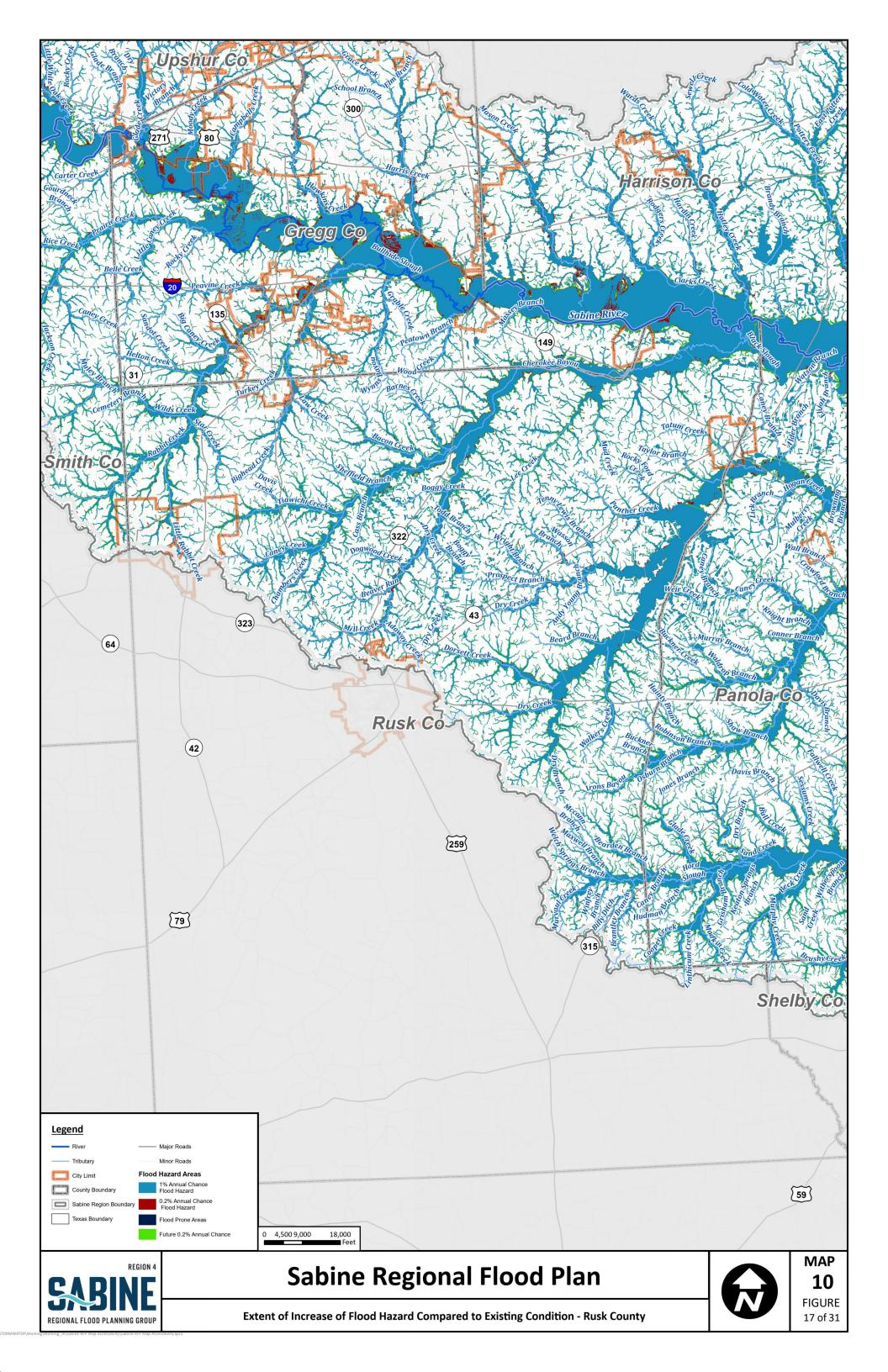


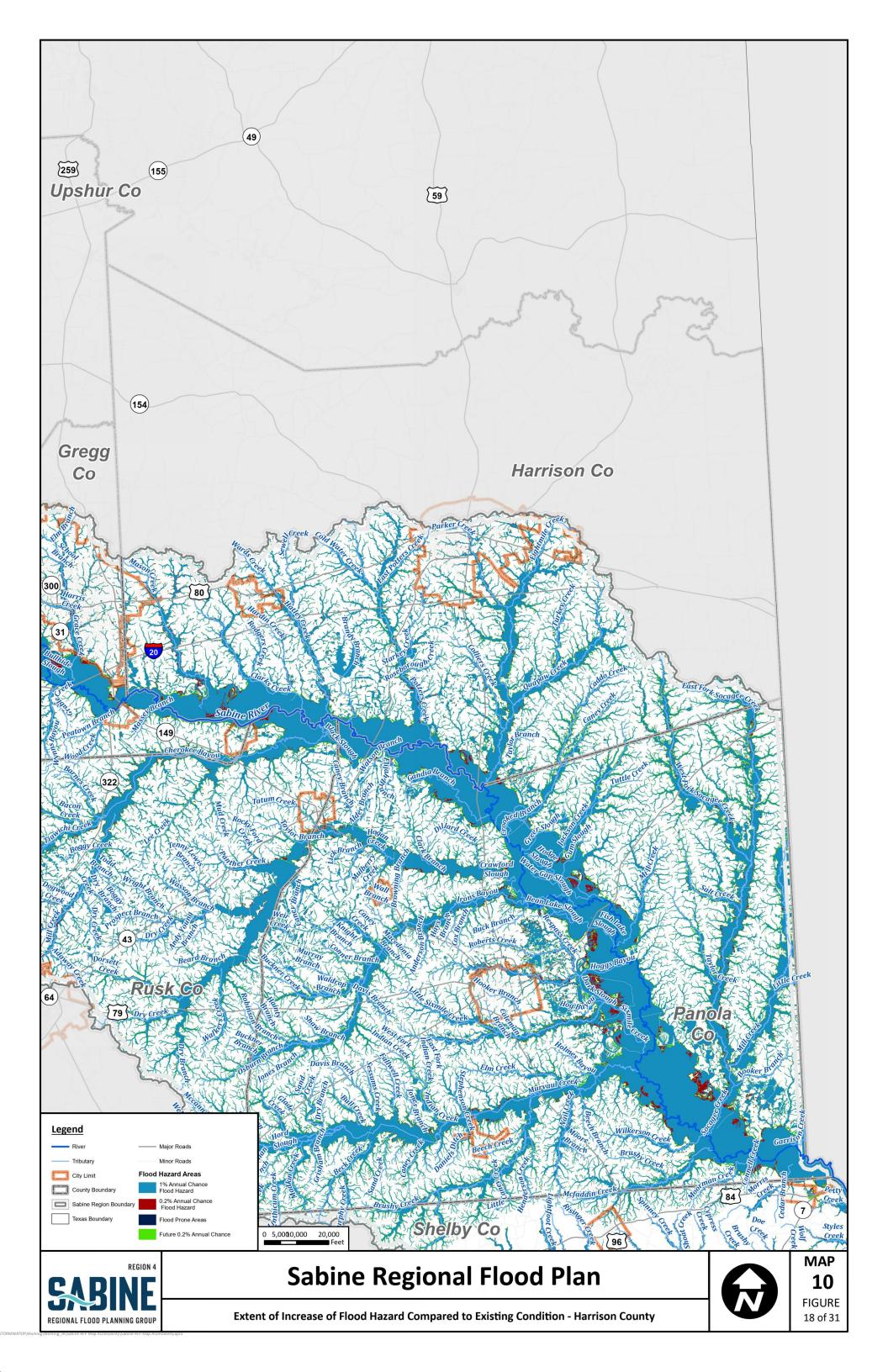


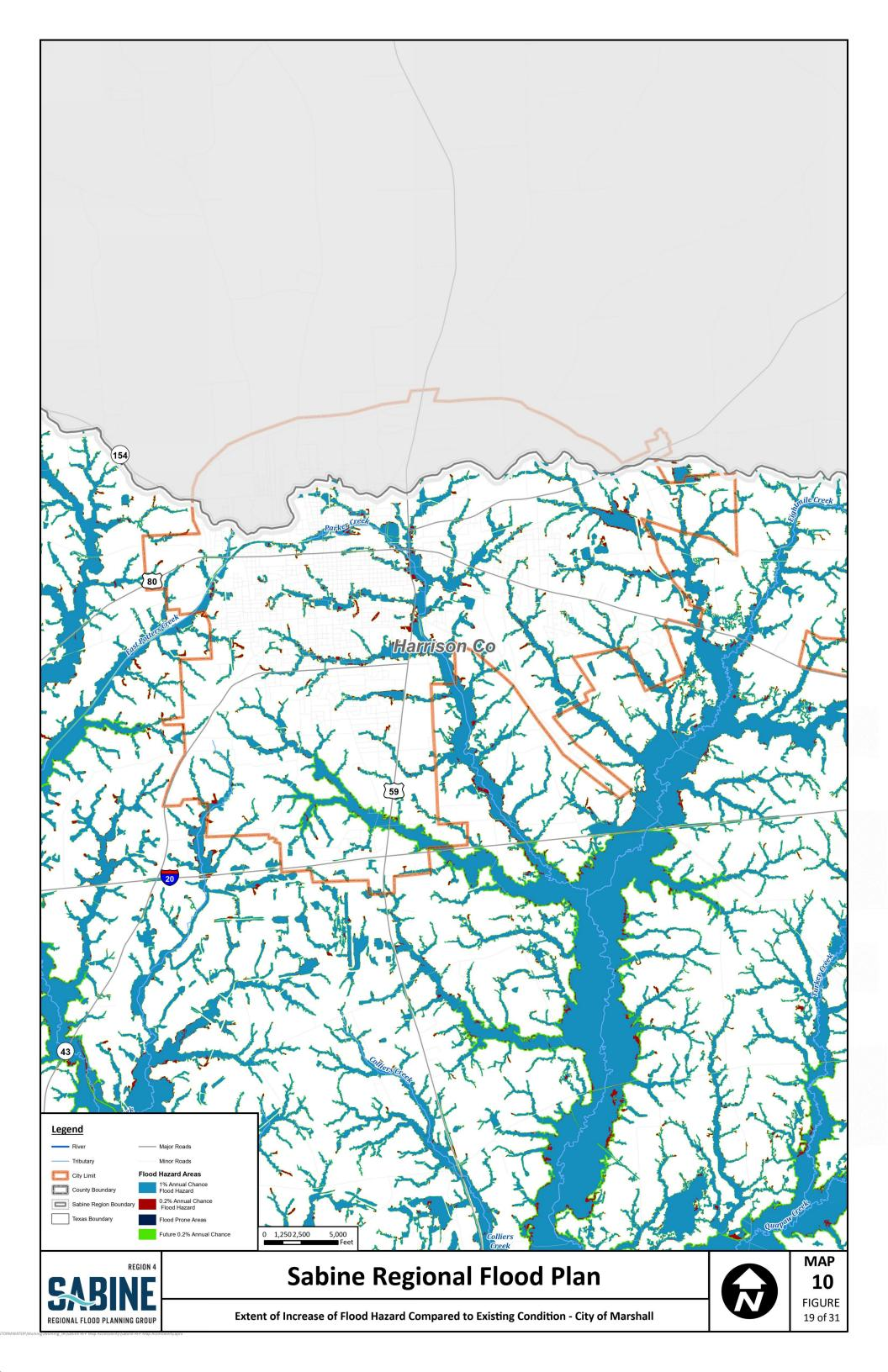


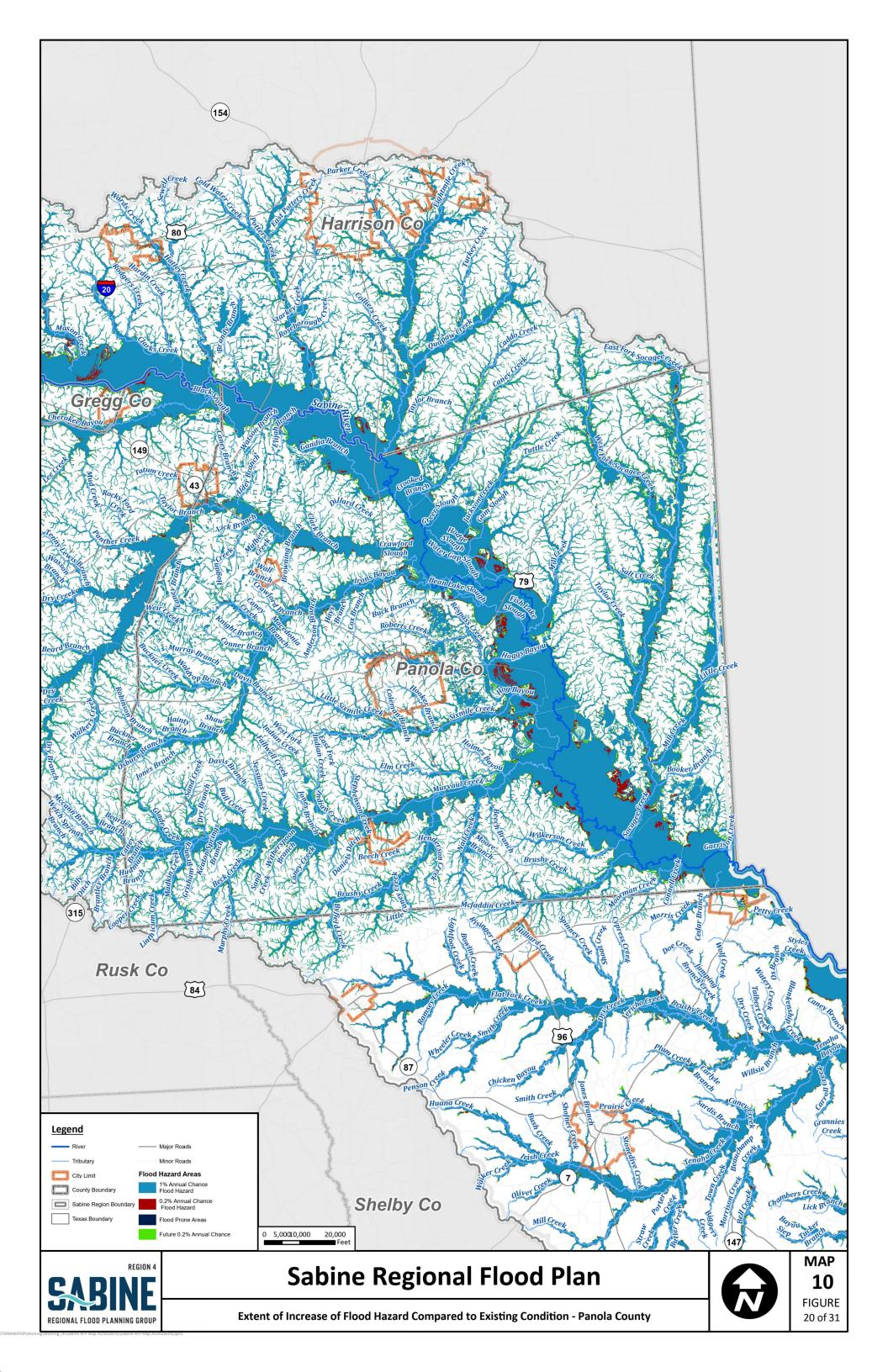


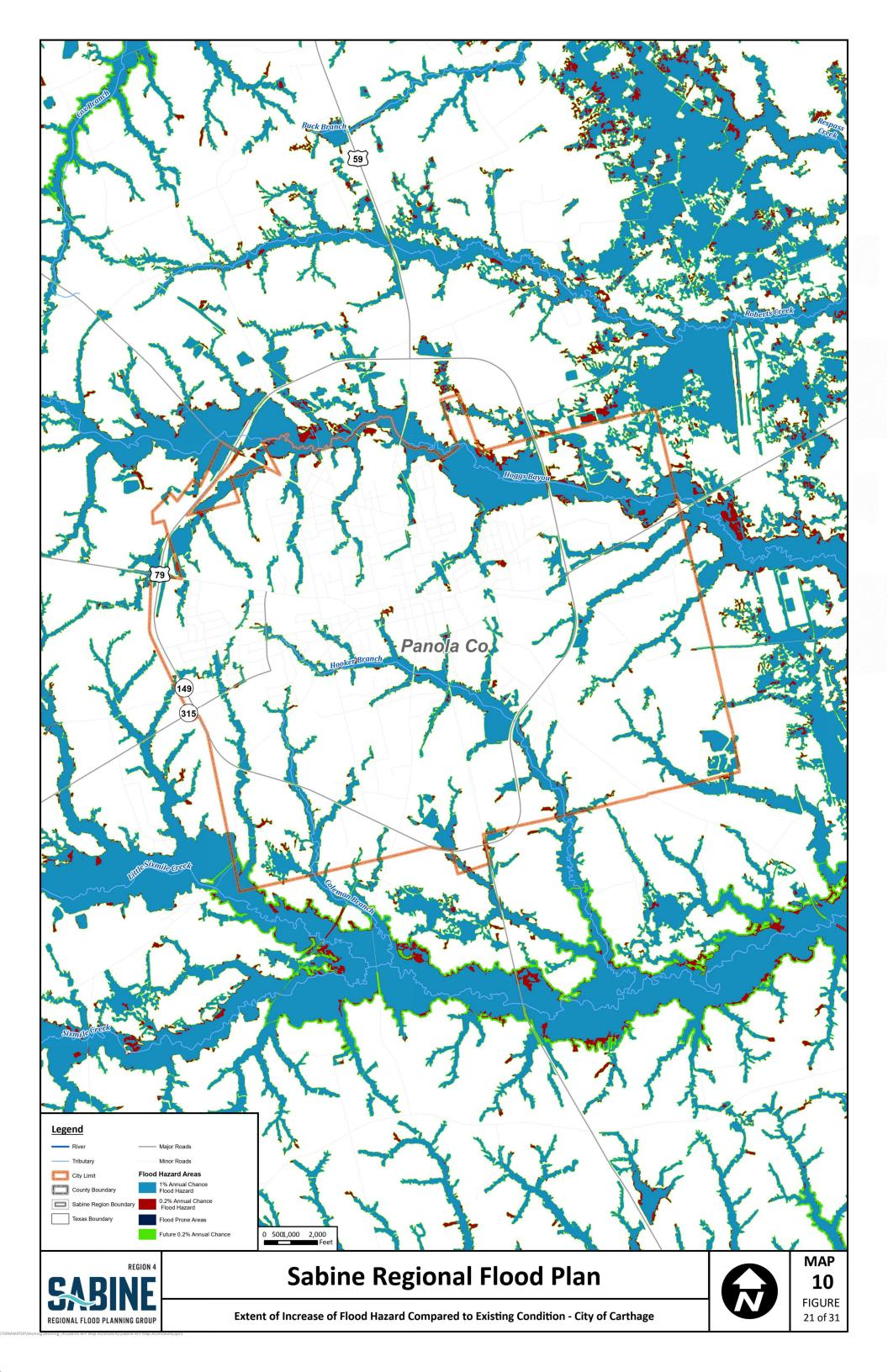


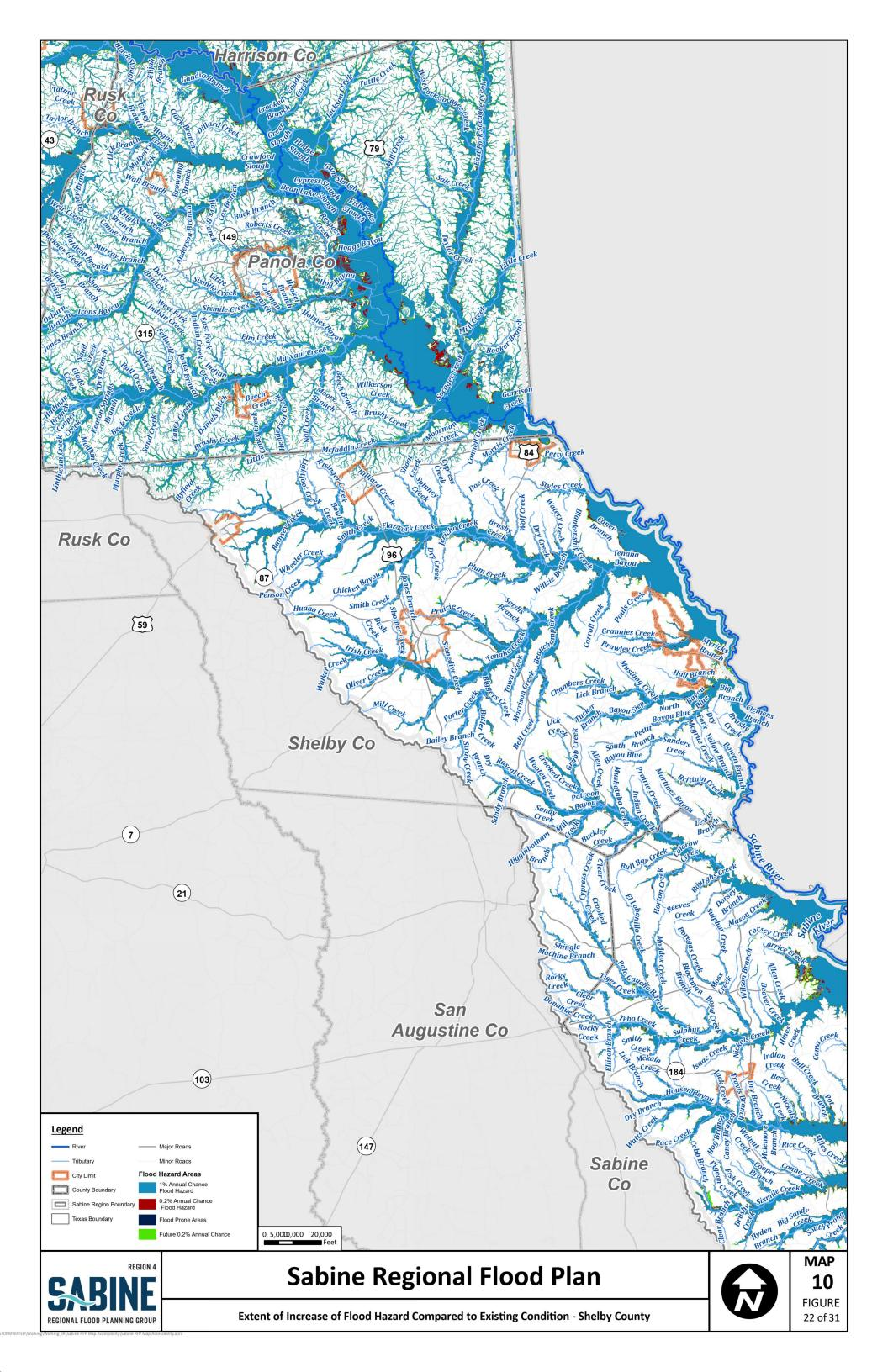


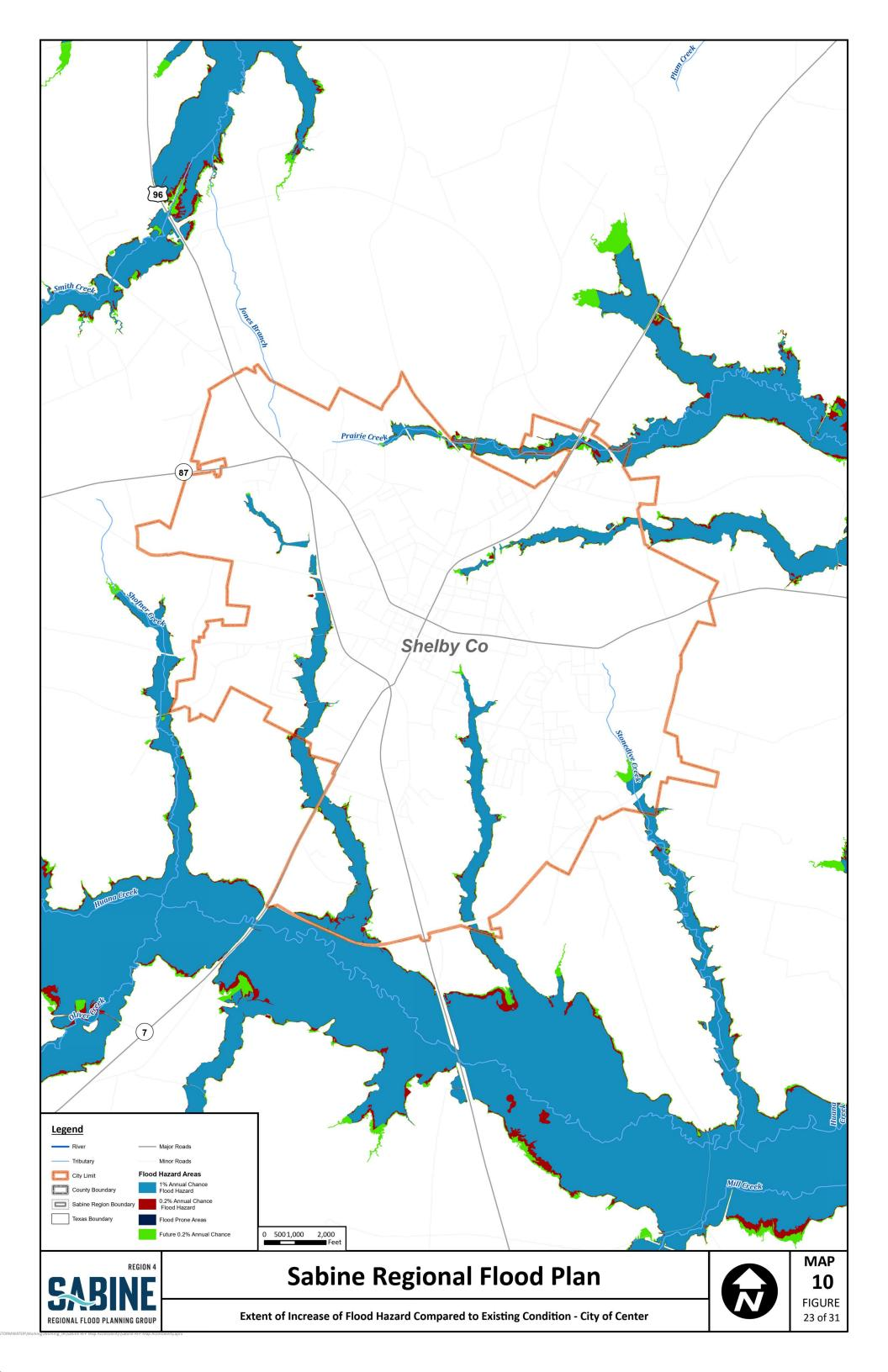


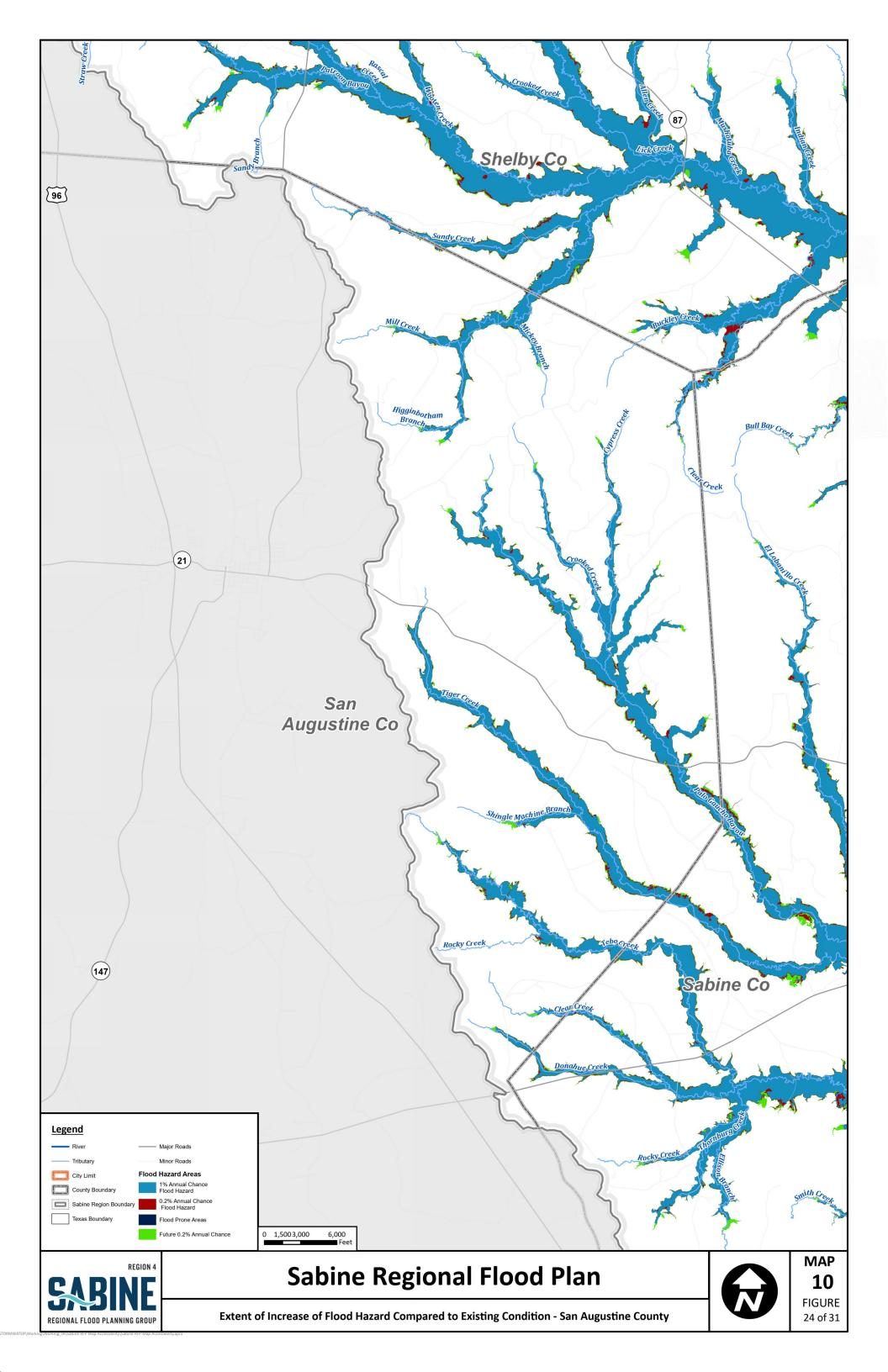


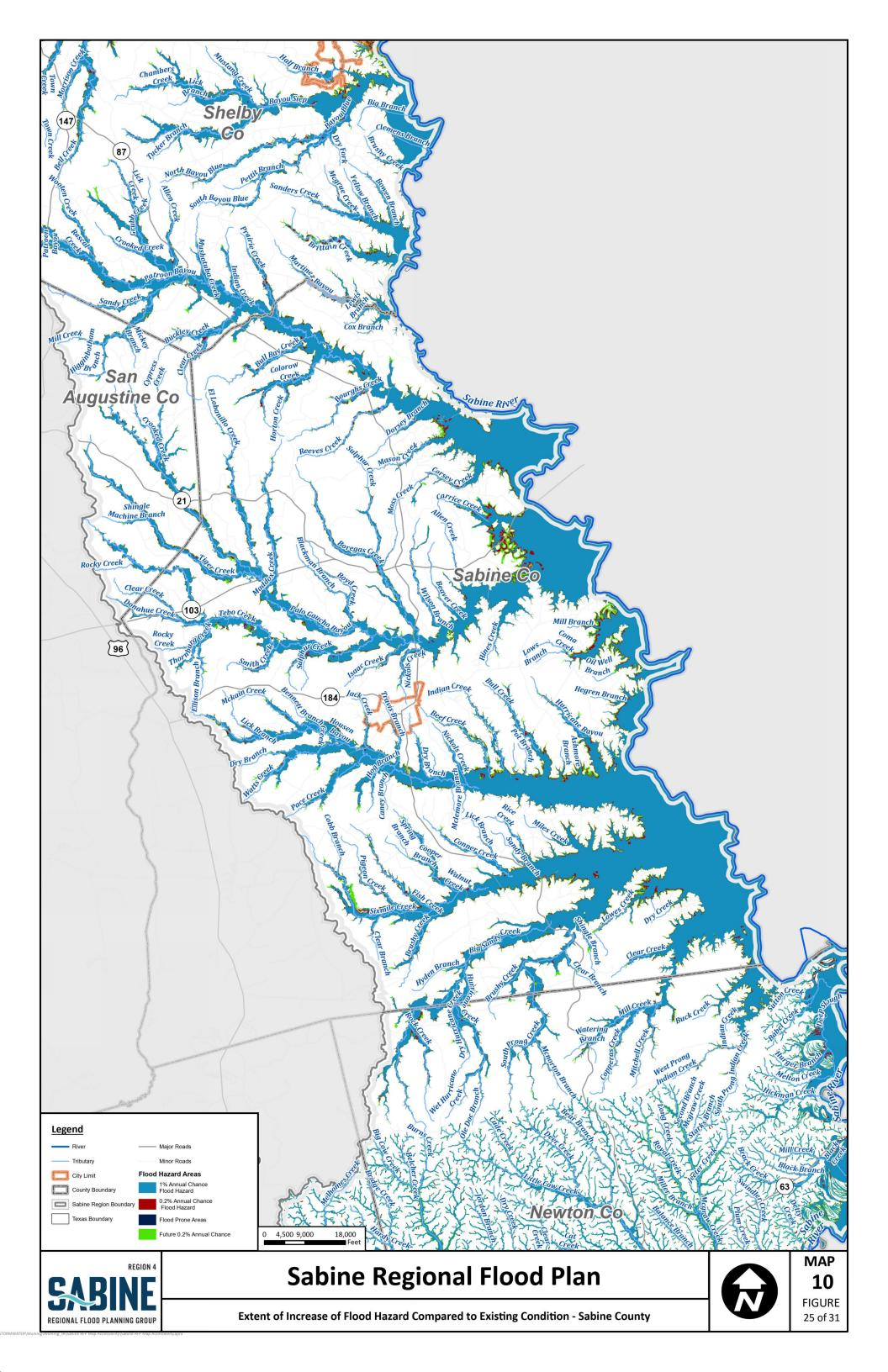


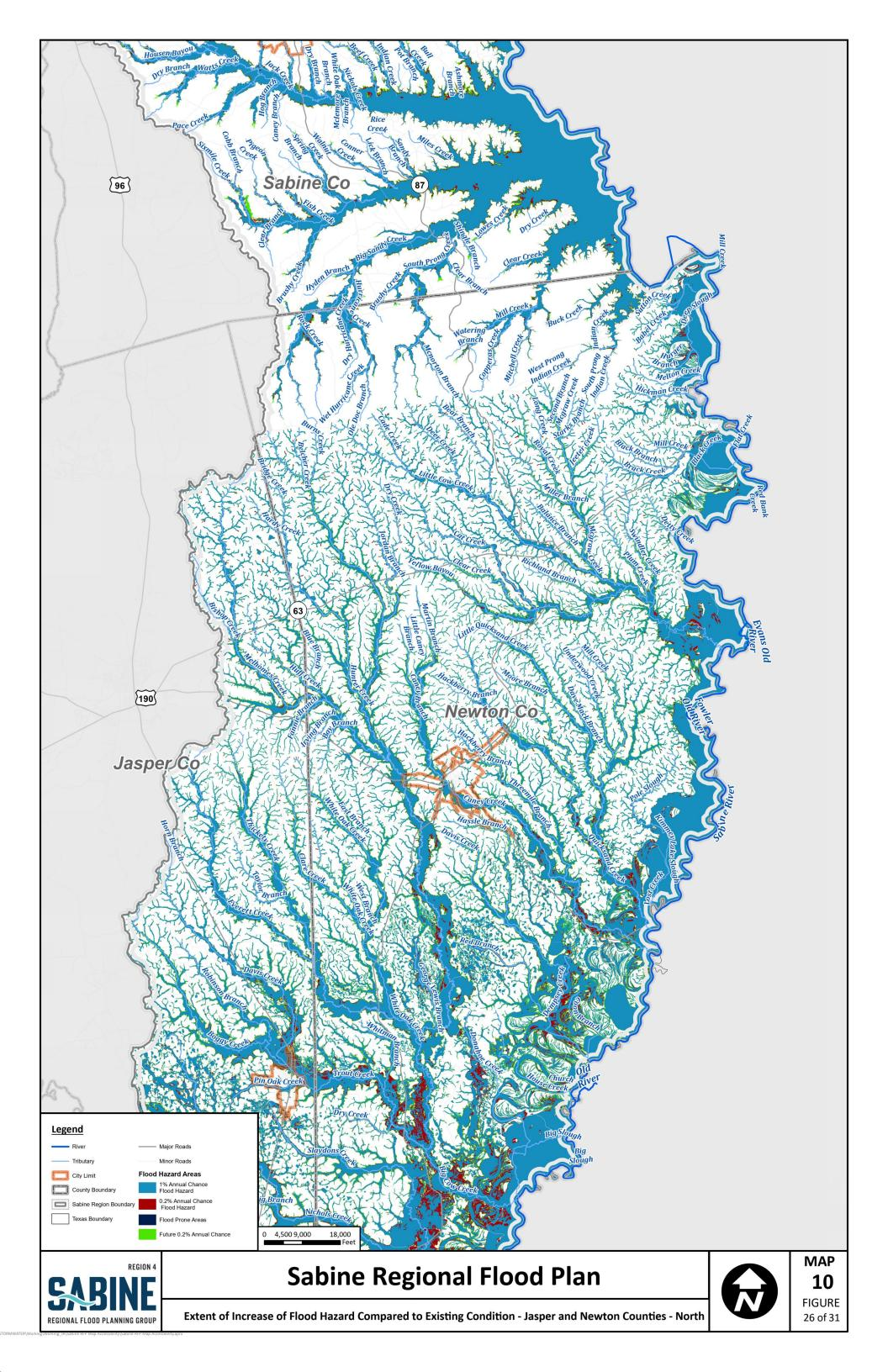


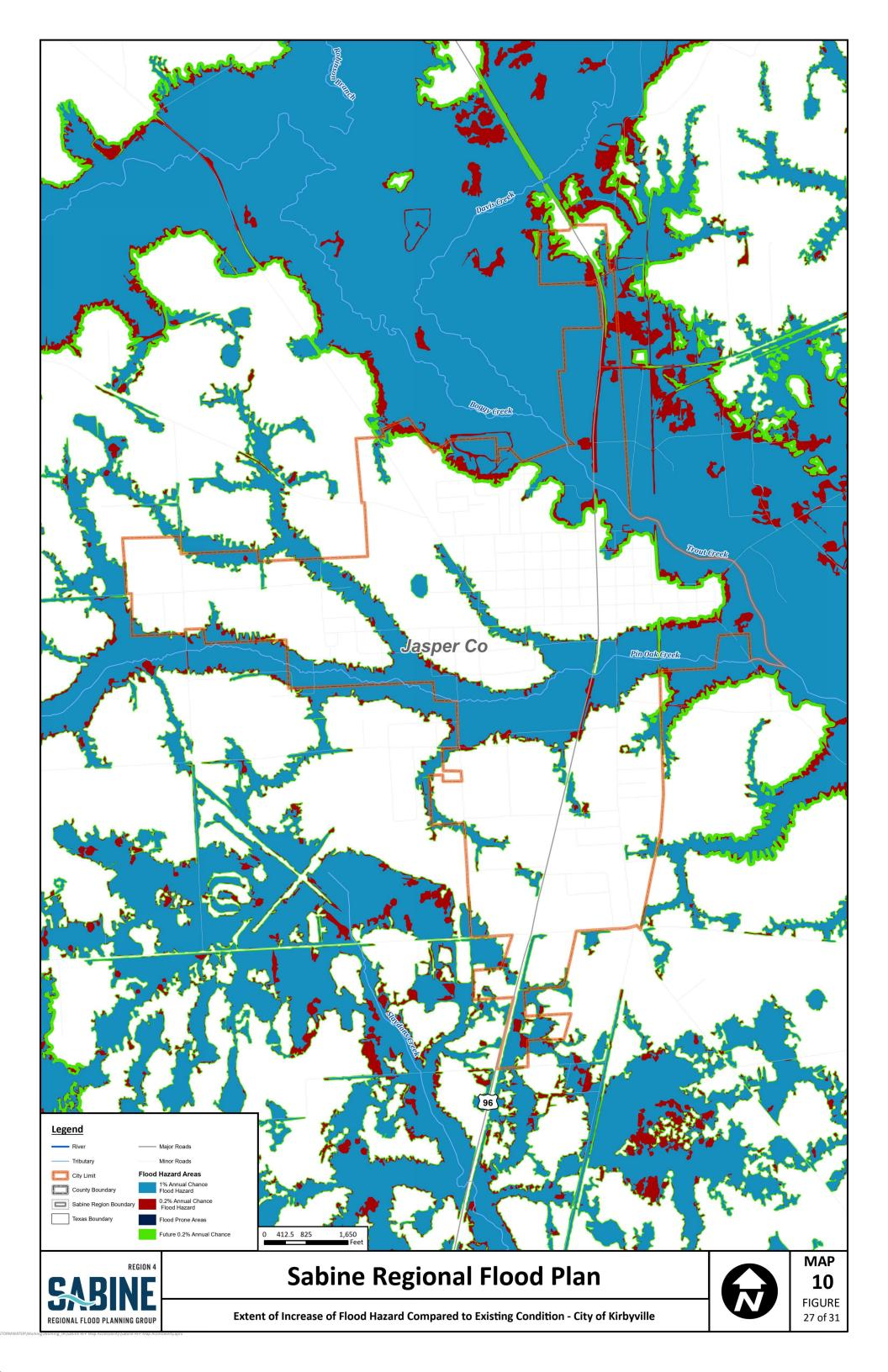


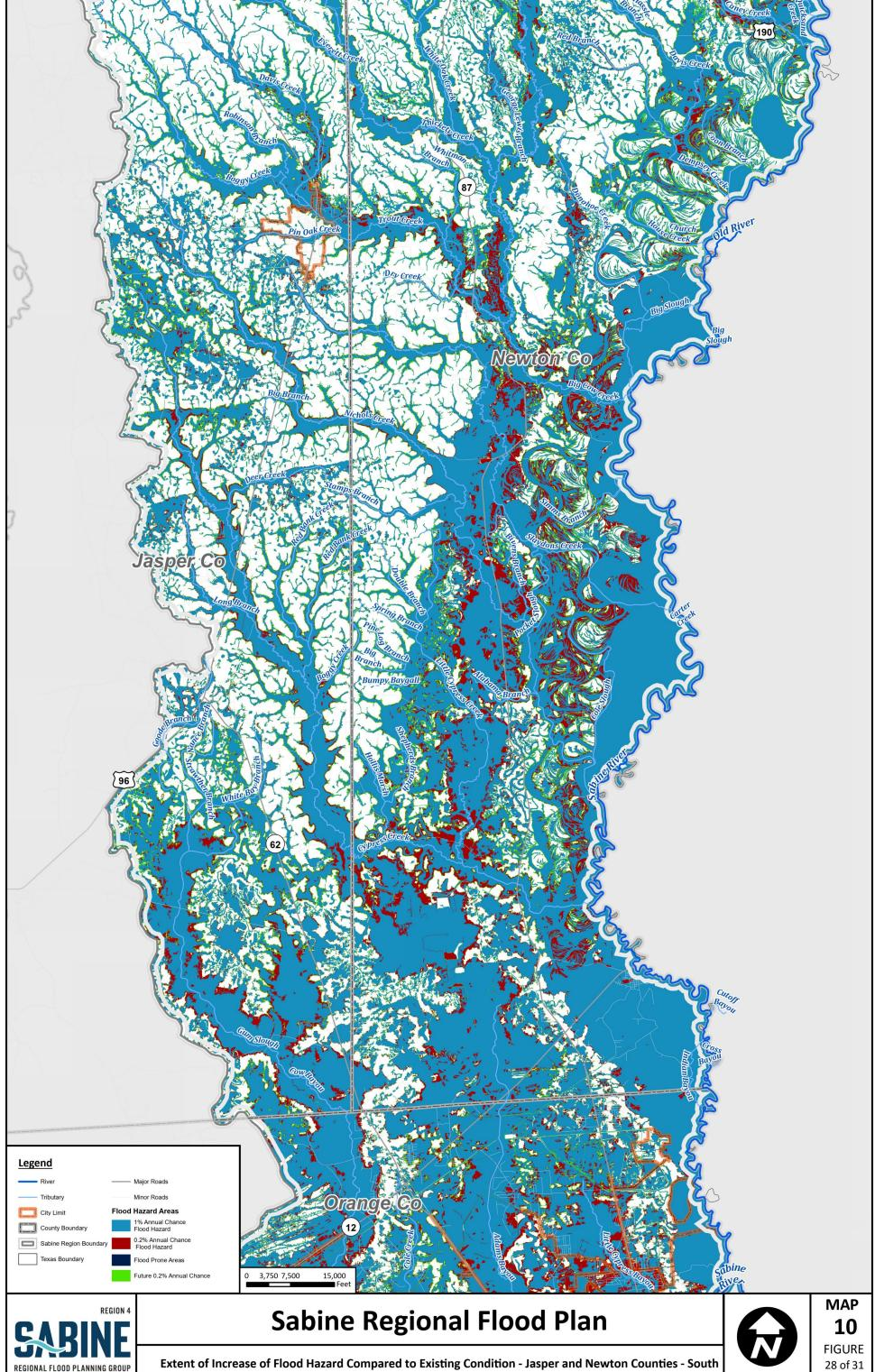




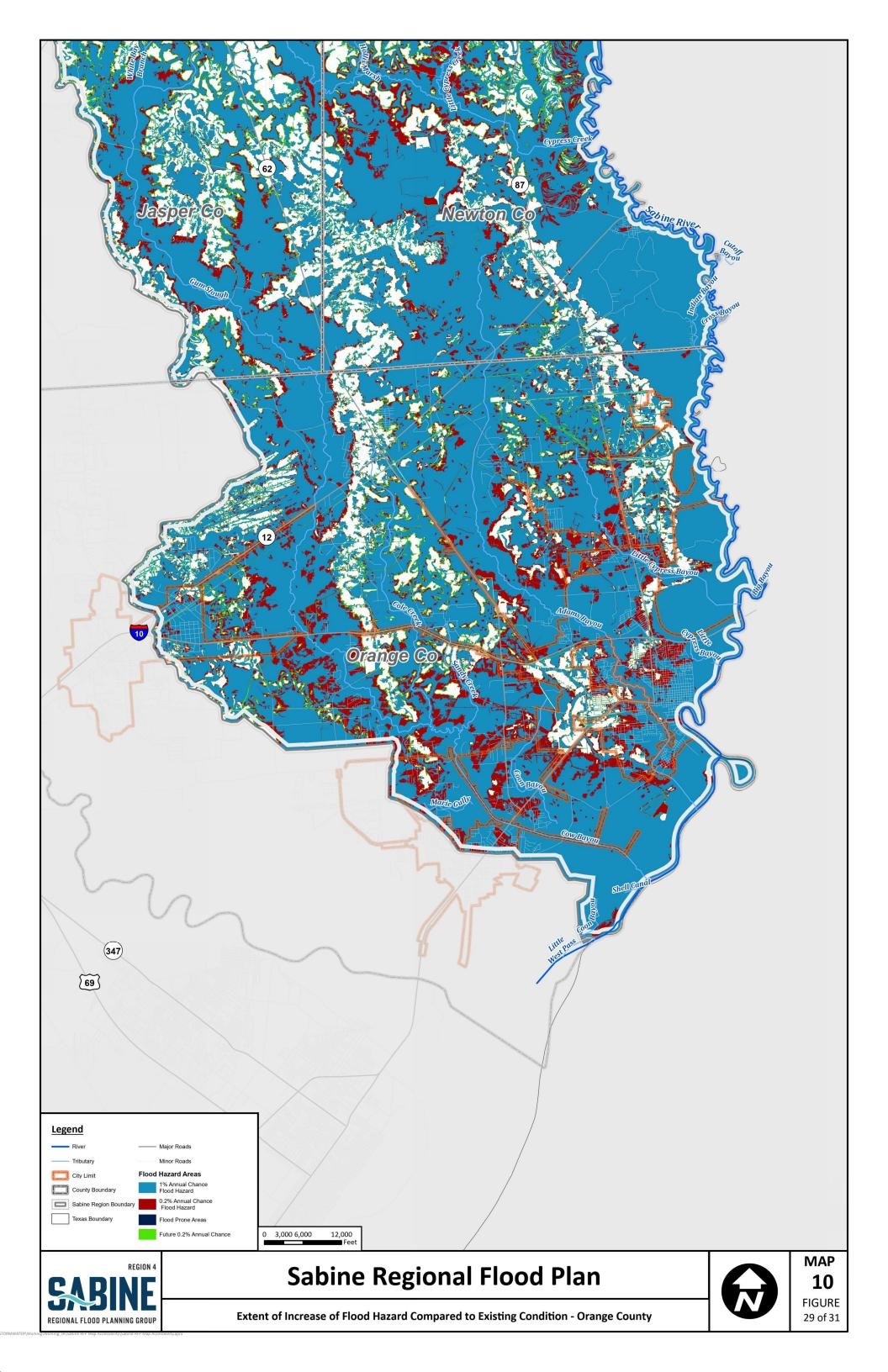


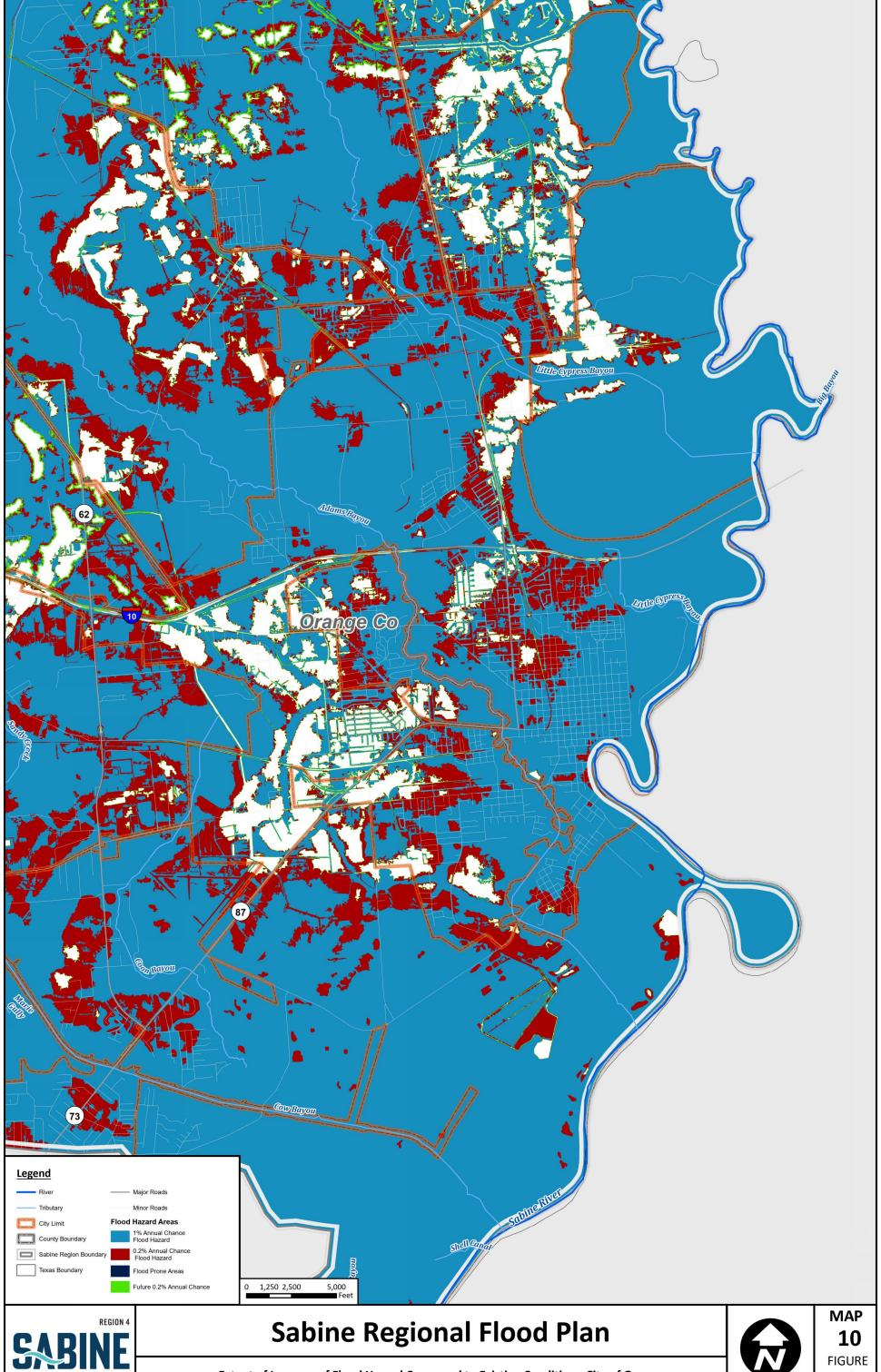






REGIONAL FLOOD PLANNING GROUP





REGIONAL FLOOD PLANNING GROUP

